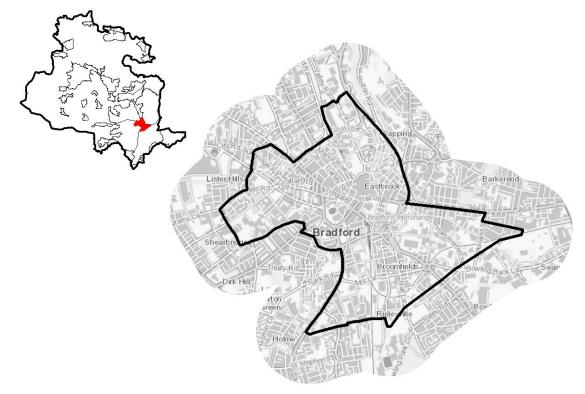
# **Bradford City Centre**

# Introduction

5.1.1 Bradford city centre is located at the heart of the District. The city centre is the key location for employment, retail, leisure and culture and the hub for public, commercial and civic services in the District. The city centre includes the main shopping, civic, entertainment and business district and also more peripheral areas such as Little Germany, Goitside, and the College and University campuses and Southern Gateway. The city centre is located to the south east of the District and falls within the Bradford West Parliamentary Constituency and City Ward.

### Figure 1: Location Plan



- 5.1.2 The City of Bradford has a proud industrial and architectural heritage. Much of this built heritage still remains today including City Hall, the Wool Exchange and the merchant's quarter of Little Germany. There are over 100 Listed Building within the city centre. In recent years, Bradford city centre has been the focus of significant investment, reinforcing its role as a driving force of economic growth and prosperity. The city centre has seen investments in major developments. This includes sizeable investment in the University and College estate and over £130m, since 2010, in public realm, new hotels, Grade A Office Space, the Broadway shopping centre, and the award winning Bradford City Park.
- 5.1.3 The city centre has a population of 9,960 with a very large percentage of the population (78.9%) falling within the working age category (16-64). It has a lower percentage of residents (18.5%) who are aged under 15, compared to the West Yorkshire and national averages (20.6% and 19.2% respectively), whilst it has a significant below average population of those over 65. The ethnic composition of the city centre is very diverse. The largest percentage (around 58.8%) of the population identify as being of Non White ethnicity, which is significantly above the West Yorkshire average (18.2%). Around 38.1%

of the population identify themselves as of Asian ethnicity, compared with 13.1% in West Yorkshire. Household composition is also very different to the regional picture, with the largest number of households (44.9%) consisting of one person households (aged under 65) compared to the West Yorkshire average (19.3%).

# **Planning for Prosperity**

- 5.1.4 The Local Plan settlement hierarchy identifies the city centre within the Regional City of Bradford as the prime focus for housing, employment, shopping, leisure, education, health and cultural activities and facilities in the District. There is a key focus on transforming its economic, environmental, physical and social conditions to support its long term regeneration. The City Centre is also identified by the Local Enterprise Partnership as a Spatial Priority Area (SPA) Main Urban Centre for investment to support growth and regeneration via public sector investment.
- 5.1.5 The SPA designation is also related to the Bradford's selection by Government to receive support from the Transforming Cities Fund and West Yorkshire-plus Transport Fund. The Leeds City Region Transforming Cities Fund programme is a major new programme of investment that aims to deliver transformational, new infrastructure and help create a step change in travel across the region. In Bradford there will be four major transport schemes focused on the city centre and costing up to £80 million, including transforming Bradford Interchange the city's primary gateway, to become a major transport hub. The Local Plan will have a key role in assisting the delivery of future investment in the city centre.
- 5.1.6 The city centre falls within the City Ward which is identified as being within the 10% most deprived wards in England. The City Ward is ranked 7th of 30 wards in the District for the Index of Multiple Deprivation. Figure 2 shows the overall picture of deprivation in Bradford

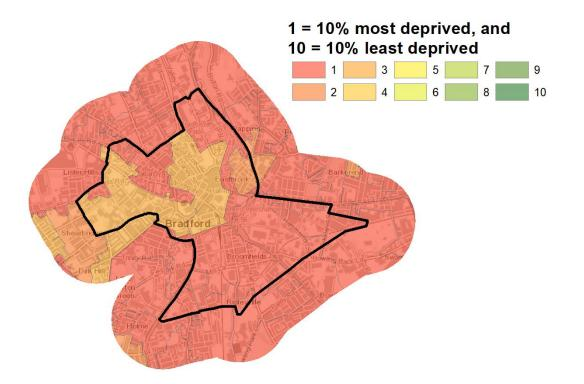


Figure 2: Bradford - Index of Multiple Deprivation

#### **Economy and Employment**

- 5.1.7 The economic activity rate in Bradford is lower (54.4%) than the West Yorkshire average (68.5%) and consists of a lower percentage of full-time employees. Annual household income at £29,999 is lower than the West Yorkshire average (£38,499) with the largest employment sectors locally being retail, accommodation & food services and manufacturing. There are higher proportions of people employed in elementary occupations compared to the West Yorkshire average and less occupied in managerial and administrative occupations and in professional occupations (24.9%) compared to West Yorkshire average of 27.9%.
- 5.1.8 The city centre is the main economic, civic, retail and service centre serving the District, and has a large employment base. The city centre is the key location for employment in the District. It is home to over 2,000 businesses (1 in 6 of all jobs in the district) which generate 31% of the District's GVA. These include 10,000 jobs in the financial and business services sector; 12,000 in the public sector; 3,500 retail jobs; and significantly for the city over 3,800 jobs in higher and further education. On the periphery, there are also significant areas of general industry. The City Centre also benefits from good connections to surrounding main urban centres including Leeds, Manchester and London, although, improvements are planned.
- 5.1.9 The City Centre has seen extensive office development in recent years facilitating growth and employment in key sectors, such as financial and business services industries. However, historically the city centre has suffered from a lack of quality office space, and consequently, the city centre does not have a recognised central business district.
- 5.1.10 The main employment area is located in the Southern Gateway, south of the main city centre. A large part of the Business Development Zone (BDZ) is also identified in the Southern Gateway. Three specific commercial led land allocations are proposed for this area (CC31/E, CC32/E, CC33/E), located within the Central Civic Business and Leisure District. It is expected that the City Centre will be the priority area for Grade A
- office developments. This is in line with the priority for regeneration and the creation of a revitalised central business District which will make a significant contribution to employment floor-space provision, whilst supporting key employment sites within the city centre. In addition, the plan will support the growth and development of the University of Bradford, Bradford College, further and higher education institutions, hospitals and research institutions and other creative industries.
- 5.1.11 Table A provides details of the preferred employment site allocations within the city centre. The preferred employment site allocations are also identified on the Policies Map and within site pro formas, together with the local strategies map for each plan area.

### Retail

- 5.1.12 As the largest centre in the District, Bradford City Centre forms the main retail and service centre serving the District. Bradford is designated in the retail hierarchy as a City Centre, which is the focus for a wide diversity of economic activity, including significant offices, residential, convenience and comparison retail including the traditional (and specialist) markets, leisure, entertainment, arts, culture, tourism, intensive sports and recreation uses and the priority centre for promotional events and activities.
- 5.1.13 The centre is focused on City Park and the surrounding Historic Core of Broadway, Market Street and Darley Street. The extent of the City Centre boundary and Primary Shopping Area are shown on the Policies Map and figure 4 below shows the City Centre area.

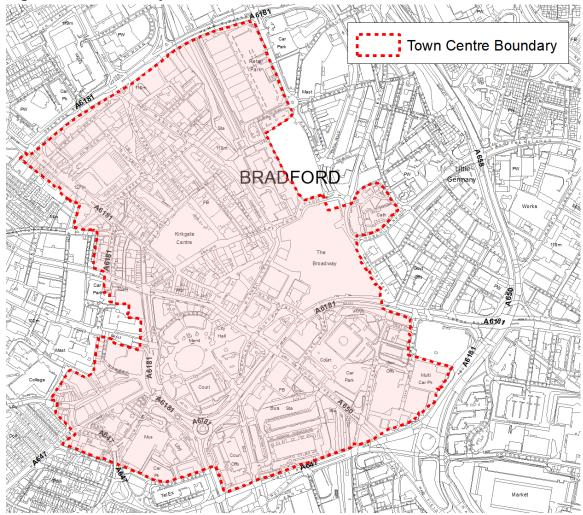


Figure 4: Bradford City Centre

5.1.14 Bradford has a strong historic centre and has attractive areas of recent high quality public realm improvements and is supported by a Business Improvement District (BID). The delivery of the Broadway Shopping Centre has resulted in the city centre being well served in terms of a modern retail offer, and provides a cohesive retail shopping area by linking the Kirkgate Centre and Forster Square Retail Park. The City Centre also has a wide range of leisure uses including the National Media Museum, the Alhambra Theatre,

galleries, the Leisure Exchange, and the bars/clubs in the West End, Sunbridge Wells and Top of Town. With further public realm improvements including the development of a new entertainment venue 'Bradford Live' which will offer modern concert hall facilities in the former Bradford Odeon building and a new purpose built market building on Darley Street with supporting new food and drink uses, Bradford has the potential to transform its visitor experience.

- 5.1.15 The Retail and Leisure Study (2019) suggests that the city centre is a strong performing centre but with areas of improvement including;
  - high vacancy rates,
  - the ring road which acts as a significant barrier for access to the City Centre
  - below average representation of financial and business services.
- 5.1.16 In relation to new comparison floor-space, it is considered that Bradford City Centre alongside Keighley Town Centre should be the focus for new comparison retail floor-space in the District with opportunities to further enhance the centre's comparison goods offer via existing in-centre stock. In terms of convenience retail floor-space a large food store in the city centre would deliver significant qualitative benefits, however the focus for Bradford City Centre should be on delivering the replacement of Oastler Market with the proposed new market building at Darley Street.

### **Transport and Accessibility**

- 5.1.17 Bradford City Centre is a major transport hub with good regional transport connections to Leeds, in the East and Central Lancashire, Manchester and Liverpool in the west. The city has excellent sub-regional connections with a considerable network of transport infrastructure. The city is also served by Leeds Bradford International Airport, beyond the city boundaries to the north east.
- 5.1.18 The City Centre is generally well served by public transport with two railway stations at Forster Square and Bradford Interchange, where the bus station is also located. Over 30,000 people per day travel into the city via either bus or train. Bradford has also been identified for a new high-speed station as part of Northern Powerhouse Rail (NPR), which would significantly improve connectivity to all parts of the country and boost the city centre economy.
- 5.1.19 In addition, plans are being developed for a Mass Rapid Transit (MRT) system across the West Yorkshire Metropolitan area, which would connect Bradford City Centre to nearby destinations being built in phases. This new system with its own brand and identity, will help provide improved quality and speed to peoples day to day journeys as well as creating focal points for new sustainable urban developments.
- 5.1.20 Parking provision in the city centre consists of public multi storey car parks, surface car parks and on street parking as well as private residential and non-residential parking.
- 5.1.21 Route 66 of the National Cycle Network has a section through the city centre that links the Spen Valley Greenway in the south to the Leeds Liverpool Canal (NCN 696) at Shipley to the north, via the Canal Road Greenway. The route is connected to the centre via an on-road section of cycle lanes. In addition, the city centre is connected to Leeds via the

Bradford Leeds Cycle Superhighway, enabling people to travel by bike on a series of routes segregated from traffic.

- 5.1.22 Major investment has been made in the city centre public realm over the past ten years. A programme of Heritage Street enhancements has been carried out which has transformed much of the city centre pedestrian area. One of the most significant investments in the city centre has been the delivery of the award-winning Bradford City Park. However, many of the roads still act as barriers to pedestrian movement, and walking and cycling routes are not as clear and easy to use as they could be. There are a number of future major public realm schemes planned for the city centre, including improving key gateways such as Bradford Interchange through the Transforming Cities Fund, City Village and an extension to the City Connect segregated cycle route to the west of the city along Thornton Road.
- 5.1.23 Air quality is an issue for the City Centre. The city centre is located inside the proposed Clean Air Zone (CAZ) and includes two designated Air Quality Management Areas (AQMAs) on the Shipley Airedale Road and Thornton Road. There are areas of traffic congestion through the centre and surrounding areas and to some extent, this results from the poor quality of the northern and western side of Bradford's Outer Ring Road which means that the route through City Centre is often quicker and thus more attractive. Levels of traffic on existing roads cause problems of congestion and pollution much of the day but especially during peak travelling hours. In terms of accessibility to car ownership, 72% of households have no car in Bradford City Centre compared with 29% across West Yorkshire.
- 5.1.24 Strategic transport infrastructure projects to be delivered within the plan period and protected routes are set out on the Policies Map with the local plan.
- 5.1.25 Key initiatives within Bradford City Centre are detailed in Table 1 below.

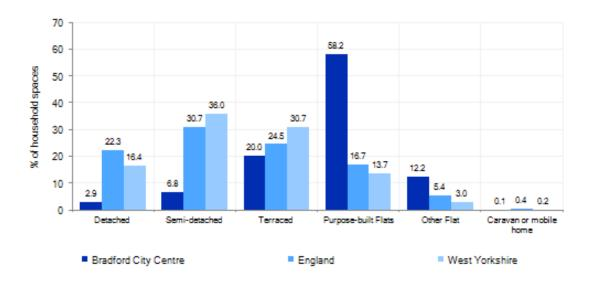
Policies Map Ref.	Project Name
TR1.B.2	Bradford Interchange and Forster Square Railway stations - Station Improvements
TR1.C.2	Bus Priority Corridors (Church Bank and Westgate)
TR.1.E.1	Bradford to Shipley and Wakefield Road Improvement Scheme

#### Table 1: Bradford Transport Projects

5.1.26 In relation to digital connectivity, the city centre benefits from average broadband download speeds of just over 31 megabytes per second, which is faster the West Yorkshire average.

# **Planning for Homes**

5.1.27 According to census data, Bradford City Centre has over 1,970 dwellings of which only 16.4%, are owner occupied, which is significantly below the West Yorkshire average of 63.4%, the majority being private rented. In terms of housing type, Bradford has a much higher percentage of flats at 58.2% compared to the West Yorkshire average at 13.7% or indeed the national average at 16.7%. Further information on dwelling types is detailed below in Figure 5.



### Figure 5: Bradford – Housing Type

- 5.1.28 The average house price for Bradford is £69,662, which is far lower than the than the West Yorkshire average of £183,194.
- 5.1.29 Figures suggest that the population density for the City Centre (30.6 persons per hectare) is well over double that of West Yorkshire as a whole (11.4), with a higher percentage of overcrowded housing and vacant dwellings than the West Yorkshire averages. Whilst the City Centre population has increased in recent years given the delivery of numerous flats from new and existing buildings, the delivery of a further significant increase in new homes in the City Centre is a key part of the overall development strategy for Bradford. It will ensure that the housing needs and aspirations of local people can be met, together with those of future residents, through the provision of both market and affordable housing. In addition, it will support the economic and regeneration aspirations for the city centre as well as its position as a Regional City.
- 5.1.30 Policy SP8 in the local plan sets out a requirement of 7,000 dwellings that will be delivered in the city centre during the plan period. These will be delivered through a mix of committed sites (those under construction or have planning permission but have not yet commenced) and allocations. Table 2 below sets out the housing position for the city centre, which also includes the application of non-implementation or discount rates for planning permissions and allocations.

Housing Target	7,000 units
Carried Forward Commitments	1,241
Commitment Discounted by 10%	1,117
Remaining Allocation Requirement	5,883
Identified Allocations	3,893
Allocations Discounted by 10%	3,504
Total Supply Contribution from Allocations	3,504

Table 2: City Centre - Summary of Housing Requirement and Supply

- 5.1.31 Once the commitments are discounted and removed from the supply this leaves a residual allocation requirement of 5,883 units. The evaluated total site supply of housing units from preferred allocation sites equates to 3,893 units which is in turn discounted by 10% for non-implementation or reduced delivery leaving a final allocation contribution of 3,504 units across all sites, which is below the remaining allocation requirement (5,883). To counter this a new Southern Gateway has been identified as a 'broad location for growth' with an additional anticipated supply of 2,500 dwellings. It is anticipated that the area will see major transformational change and an uplift in values following delivery of major infrastructure, including a potential new city centre NPR station within or close to this area. This will in turn facilitate changes in current land uses as part of the long term regeneration of the area.
- 5.1.32 The area does not currently include specific identified sites to meet the residual target in line with NPPF paragraph 67, as delivery is anticipated towards the end of the plan period following delivery of major infrastructure in this area. Specific sites within this area will be identified as part of any Local Plan review underpinned by relevant and up-to-date evidence.
- 5.1.33 The city centre is not constrained by Green Belt. The sites within the city centre have been identified as preferred housing site allocations to meet the city centre's housing requirement and have the potential to support a range of housing types including flats, conversions and higher density urban houses. Table B sets out the preferred option

housing sites and these are also identified on the Policies Map and the Site Pro formas together with the local strategies map for each plan area.

5.1.34 The development of site allocations should be in accordance with specified development guidelines and approximate minimum site provision figures and all other relevant policies of this Local Plan.

# **Planning for Places and Communities**

### **Historic Character**

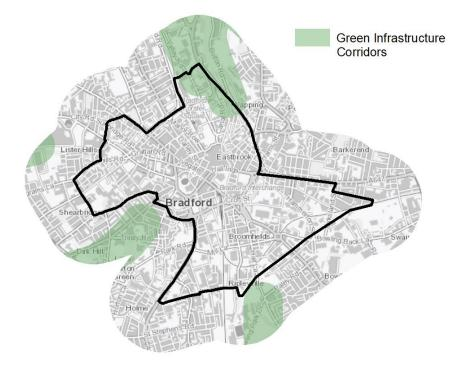
- 5.1.35 Bradford, was first a settlement in Saxon times and by the middle ages had become a small settlement centred on what are now Kirkgate, Westgate and Ivegate, at the junction of three valleys in the basin of the River Aire. The city centre enjoys a substantial, high quality Victorian architectural heritage where the Victorian buildings of Bradford City Centre stand as testament to the city's former affluence and industrial heritage. In some areas such as above Market Street and Little Germany the historic urban fabric remains.
- 5.1.36 Bradford City Centre possesses a wealth of built heritage from its Victorian heyday, much of which remains intact today. The city centre contains many important historic buildings and spaces. These make a considerable contribution to the character, quality and appearance of large parts of the City Centre. The city centre includes four conservation areas (The City Centre, Goitside, Little Germany and Cathedral Precinct).
- 5.1.37 There are a total of 276 Listed Buildings within the city centre, the majority of which (264) are Grade II Listed. There are three Grade I Listed Buildings (Bradford Cathedral, The Wool Exchange and Bradford City Hall) and nine Grade II\* Listed.
- 5.1.38 The City Centre was the subject of a Townscape Heritage Initiative (THI), funded by a £2 million grant from the Heritage Lottery Fund and Bradford Council. The Council has worked actively with Historic England to introduce the UK's first Local Listed Building Consents Order for the Little Germany Conservation Area.

### Green Infrastructure, Ecology, Open Space and Flood Risk

- 5.1.39 Despite being heavily urbanised the city centre has a range of corridors and spaces that contribute towards its Green and Blue Infrastructure. These corridors and open areas contribute towards the areas Green and Blue Infrastructure networks that form part of the District's Green Infrastructure network and should be protected and enhanced. These areas are multi-functional in nature and help to deliver benefits for biodiversity, reduce flood risk, provide public rights of way, and areas of open space.
- 5.1.40 Key blue corridors, include the route of the Bradford Beck through the city centre (although much of this route is culverted) Green corridors on the whole do not extend into the city centre but there are a number key open civic spaces, areas of street trees and small landscaped areas of public realm. The Council undertook a Green Infrastructure (GI) Study to assess the existing and future potential of green infrastructure within the City Centre. The GI Study (2014) puts forward a number of Key Green Infrastructure Interventions to improve the ecology of the city centre. These focus around the theme of

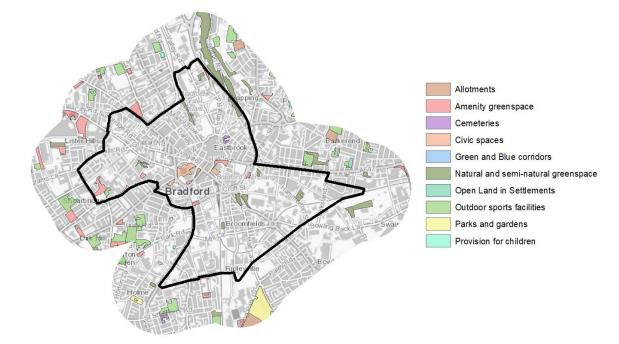
'Greening the Grey' and cover 5 Key Interventions including green streets and gateways, habitat highways, green roofs and walls and blue green links.

GI corridors of importance into and on the fringes of the city are shown in figure 6 below.



### Figure 6: Green Infrastructure Corridors

- 5.1.41 There are 15 sites identified as open space covering an area of around 8ha. The key sites within the City Centre are
  - City Park Centenary Square and
  - Bradford University Campus.
- 5.1.42 There is a notable deficit in open space provision in the city and also an imbalance between the different typologies of open space that currently exist. In terms of the distribution of spaces across the settlement area the figure 7 shows that there are large parts of the City Centre where there is no provision of open space. Additional provision should focus on the typologies with the highest deficiencies which are Outdoor Sports, Parks and Gardens and Provision for Children sites. The City Centre would benefit from the additional provision of these types of open space.



#### Figure 7: Bradford - Open Space Overview

5.1.43 Bradford's location means that parts of the city centre are at risk of fluvial flooding from the Bradford Beck and Eastbrook. Due to the surrounding topography and extensive urbanisation of the city centre, there are also areas which suffer from surface water flooding issues. In particular, there are areas of high fluvial and surface water flood risk, particularly along the northern entrance to the city centre along Valley Road and associated Bradford Beck corridor, and South of the city centre around Nelson Street and Britannia Street.

### **Community Infrastructure – Education, Health and Utilities**

- 5.1.44 Bradford has a wide range of community and civic facilities to meet the needs of local people. These include post offices, market, places of worship, health and community centres, courts, a library and education facilities.
- 5.1.45 The City Centre is served by 1 primary school (Rainbow Primary School). There are no secondary schools within the city centre itself. The City Centre is however well catered for in terms of further education. Students have the opportunity to access post 16 education at Bradford College and New College Bradford, which is located in the Southern Gateway near the Interchange. Higher education is available at the University of Bradford.
- 5.1.46 Pupils attainment levels at Key Stage 4 (GCSE) is below the West Yorkshire and national (England) average scores 328 compare to 353.5 and 366.3 respectively.
- 5.1.47 The city has a number of NHS registered healthcare facilities within the centre. Secondary (acute) healthcare is provided at Bradford Royal Infirmary, around 3km to the north west and St Luke's Hospital around 1km to the South West. Average life expectancy at birth is 74 for men and 79 for women, which is marginally below the West Yorkshire and England average. However, healthy life expectancy is only 52 years for men and 50 for women, is well below the national and regional averages.

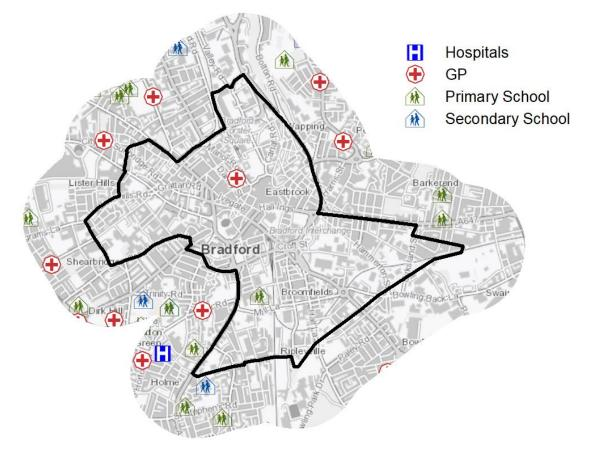


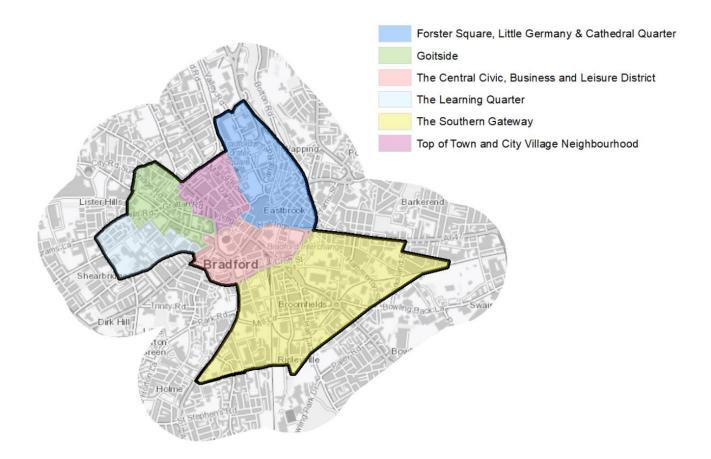
Figure 8: Location of schools and medical facilities in and on the edge of the city centre

5.1.48 When planning for the long-term development of the City Centre, it is vital that new development is supported by the appropriate infrastructure. The capacity, quality and accessibility of services and facilities are all key components in ensuring people can enjoy living, working and visiting the area. The Council will continue work with key infrastructure providers and others including the Local Education Authority, Clinical Commissioning Group and utilities providers to determine the impacts of future growth and development on local infrastructure capacity and provision. Further infrastructure details will be published through the Local Infrastructure Plan and as part of the Regulation 19 stage of the local plan.

# **Local Area Strategies**

5.1.49 This section of the plan breaks down the city centre into a series of local neighbourhood areas with supporting spatial strategies. It builds upon earlier section information to provide further context and directions for growth.

Figure 9: Bradford City Centre Local Strategy Areas



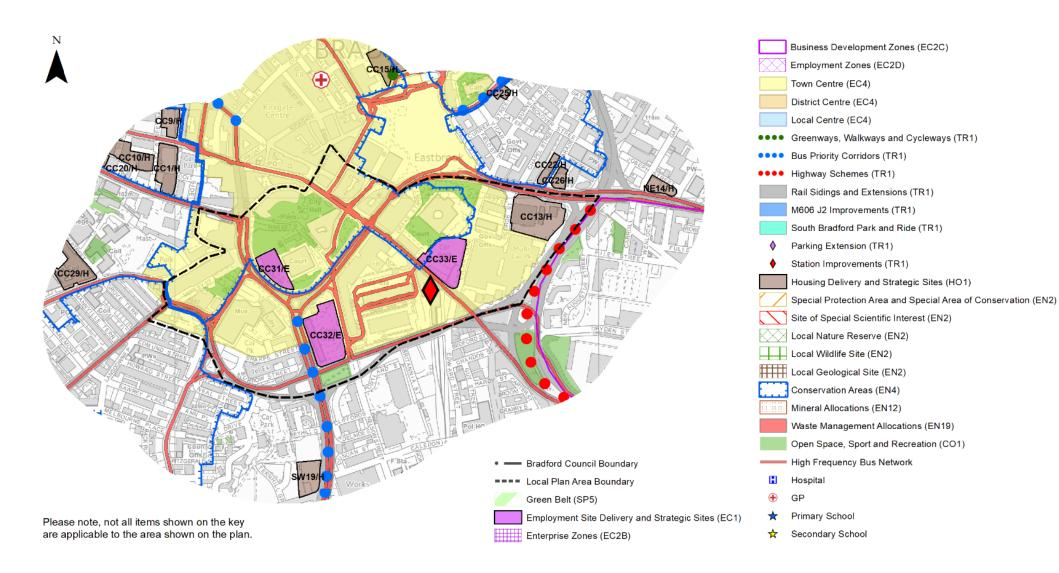
# Local Area Strategy - The Central Civic, Business and Leisure District (CCBL)

The Central Civic, Business and Leisure District area covers the Victorian commercial core of Bradford and embraces many of the city centre's most historically and architecturally important buildings, such as the Wool Exchange, City Hall, former Bradford Odeon, St George's Hall and the Alhambra. The award winning City Park has created a high quality, successful focus for the city centre.

This area will be a key a location for civic, business and leisure uses and as part of the growth and regeneration of the area as an employment and leisure led quarter of the City Centre, an exemplar for new Grade A office space and business innovation. This will include:

- Delivering 200 new dwellings on one site (CC13/H)
- The development of 3 key commercial sites for high quality office space and business use.
- Supporting the vitality and viability of Bradford as key location for civic, retail, office, leisure and cultural development as well as residential led mixed use development. Supporting the highest quality architecture and public realm design in this area.
- Supporting opportunities to improve cycling and walking connectivity to the Interchange station and surrounding areas. An improved
  pedestrian environment, including pedestrian priority streets at Bridge Street, Hall Ings, Market Street and Cheapside. New walking and
  cycling routes to connect the neighbourhood to the rest of the city; Green Infrastructure enhancements connecting into the Bradford West
  Cycle Route.
- Transforming the city's primary gateway around Bradford Interchange, with opportunities for the creation and enhancement of new and improved areas of high quality public realm, improved streetscape environments and mixed use development.

# Local Area Plan - The Central Civic, Business and Leisure District (CCBL)



City of Bradford Metropolitan District Council – Bradford District Local Plan 2020-38

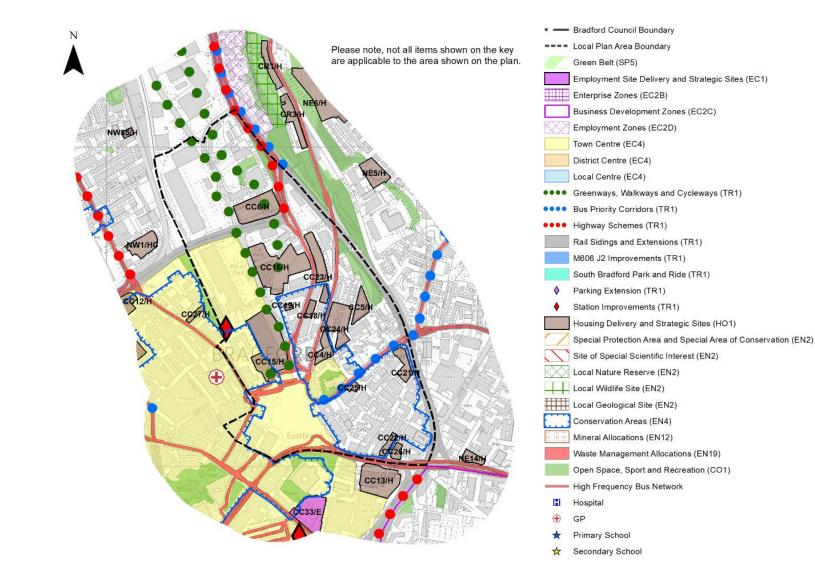
# Local Area Strategy - Forster Square, Little Germany and Cathedral Quarter (FLC)

Little Germany is a fine example of a 19th century merchant's quarter. There are two Conservation Areas in the neighbourhood – Little Germany and the Cathedral Quarter, which climb up the hillside often to quite dramatic effect and give the area a distinctive character. The Cathedral Precinct Conservation Area incorporates the ecclesiastical buildings that sit on a piece of rising ground to the east of the city and the impressive collection of warehouses below. There are many key historic buildings in the area, including the Cathedral Church of St Peter.

The northern part of the neighbourhood around Forster Square station is characterised by low density retail developments, vacant sites and surface car parks, which detract from the quality of the historic Midland Mills and Conditioning House and the gateway to the city centre.

The new Broadway Shopping Centre has stimulated development activity and introduced more life and activity and a better urban form to this area. Key strategic growth directions include:

- The delivery of residential development totalling at least 1,431 dwellings over the plan period
- The sensitive integration of new housing growth within Little Germany with strong connectivity to the existing built form.
- Large scale mixed use allocations around Forster Square to support significant increase in housing, business, retail, public realm improvements and new open space.
- The protection and enhancement of the historic urban fabric, together with key green infrastructure and pedestrian and cycle corridors the route of the Bradford Beck, City Connect and the Canal Road Greenway and the integration of new green infrastructure through development

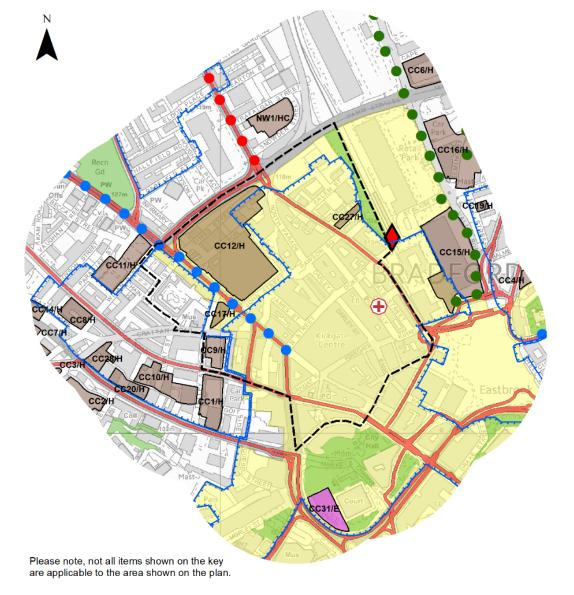


# Local Area Plan - Forster Square, Little Germany and Cathedral Quarter (FLC)

# Local Area Strategy - Top of Town - City Village Neighbourhood

The Neighbourhood covers much of the historic commercial and retail core of the City Centre, and thus contains a wealth of historic buildings and urban form. The retail core of the area is a pedestrianised zone and is mostly easy to walk around but has been impacted by the opening of the Broadway Centre. Traffic on Westgate and Manor Row and other internal streets however create unpleasant walking environments, and confine and isolate the pedestrian zone and existing squares in the area are not attractive. The majority of The Top of Town - City Village Neighbourhood is part of the 'City Centre Conservation Area'. The tallest building in the neighbourhood Highpoint is one of its most visible. Key strategic growth directions include:

- Delivering new residential development on preferred allocation sites totalling 707 dwellings over the plan period. The main residential focus will be supporting delivery of the City Village focused around the Oastler centre site which will be a mix of new build and conversions.
- Improving connectivity to public transport and pedestrian and cycle movements from north to south and east to west linking to Forster Square station. Public realm improvements to help better connect the top end of town with the main shopping area, including a new space and a more pedestrian focussed environment at Rawson Square, and a refurbished Nutter Place
- Ensuring that new residential growth is supported by the right scale of community infrastructure
- Supporting a new city centre market and open space on Darley Street and delivery of new retail and leisure uses through the re-use of existing buildings on North Parade
- Improved pedestrian priority on Westgate through new crossing points and public realm enhancements, including around the former Yorkshire Building Society premises at High Point
- Improved links between the city centre and Manningham over Drewton Road. New development to create improved environment on Drewton Road and Hamm Strasse.



# Local Area Plan - Top of Town - City Village Neighbourhood



# Local Area Strategy - Goitside

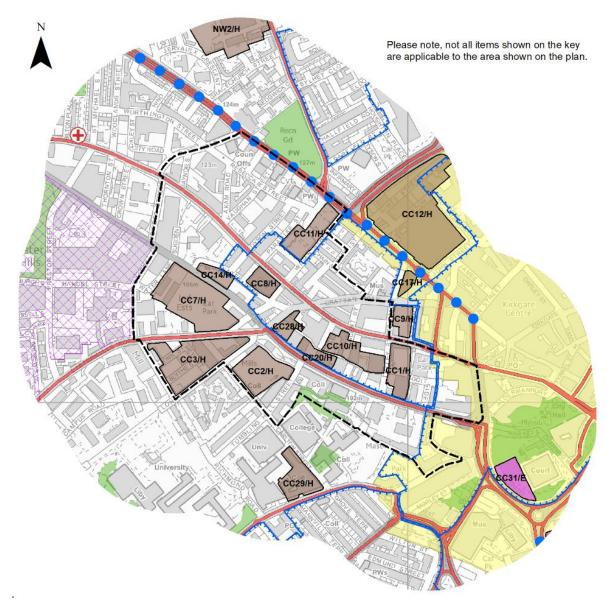
The Goitside area of Bradford was traditionally the industrial centre of the city. With the steady decline of the wool and manufacturing industries, many of the former mills and warehouses are either vacant/under-occupied or have been converted to small units aimed at students. The further conversion of these remaining buildings to residential units and development of new high quality buildings will not only supply much needed homes but also continue the regeneration of this former industrial hub.

The area north of Thornton Road is covered by the Goitside Conservation Area. This area evolved drastically since the Industrial revolution and contains an abundance of historic industrial mill, warehouse and other industrial buildings along principle roads which are now traffic dominated and difficult for pedestrians to cross. Many of the pedestrian routes through the area are full of character with stairways, alleyways and setted surfaces. However, these routes are not as clear, safe or accessible as they could be and there is currently little public nor natural assets.

Key strategic growth directions include:

- Further residential led development for 1,295 homes, complimented with small scale retail and leisure at ground floor levels to encourage active frontages on sites and within underused and vacant buildings.
- Encouragement for new live/work units and small workshops to build upon the fledgling creative industries sector in the city centre
- Innovatively designed new developments which respect and reflect the industrial heritage of the area with gateway development and a new landmark building at the junction of Thornton Road and Listerhills Road
- Enhancements to the open space network, improved pedestrian environment and tree planting and support for and proposals which reinforce the Bradford Beck to create a linear greenspace.
- Promoting Thornton Road Cycle Super Highway as a premier green gateway with links through the city centre to other Cycle Super Highways.

# Local Area Plan - Goitside





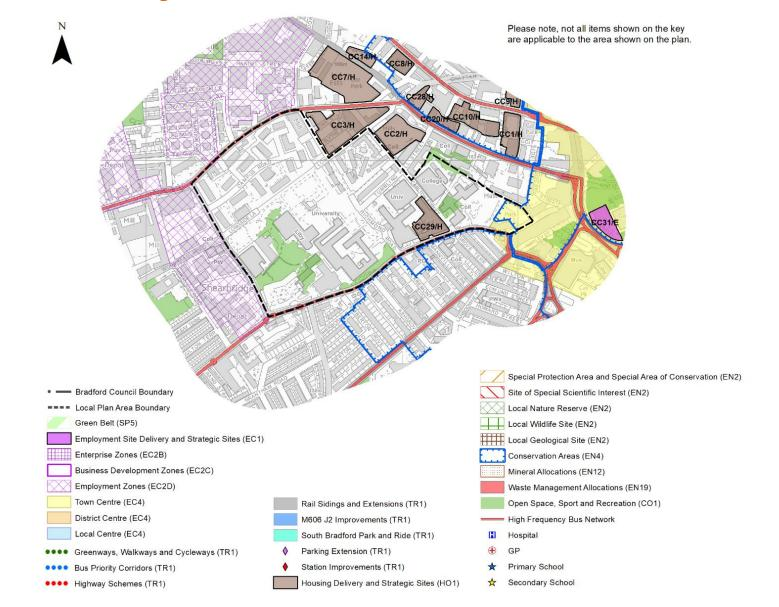
# Local Area Strategy - The Learning Quarter

In recent years, the University and College campuses have expanded significantly and continually improved the standard of facilities on offer. This expansion has seen an increase in student members and resulted in a massive increase in quantity and quality of the student living offer to meet this demand in particular at The Green where new innovative and contemporary architecture included the use of green technology.

The learning quarter however feels relatively isolated from the wider city centre with limited visual and physical links, particularly to Thornton Road

Key strategic growth directions include:

- New residential development on totalling 190 dwellings over the plan period.
- Enhancements to existing streets within and on the edge of the campus to make them more pedestrian and cycle focussed. This could include Sustainable Urban Drainage solutions (SUDs) such as swales to contribute to the concept of green streets



### Local Area - The Learning Quarter

# Local Area Strategy - The Southern Gateway

The Southern Gateway is currently an industrial area south of the city centre. It does not have a strong character and is a rather ad-hoc mix of light industrial units, vacant and underused sites and buildings and large areas of surface car parking. It does however contain some existing residential development, the city police station, the Rainbow Primary School and the new sixth form college. Croft Street creates a major obstacle for pedestrians.

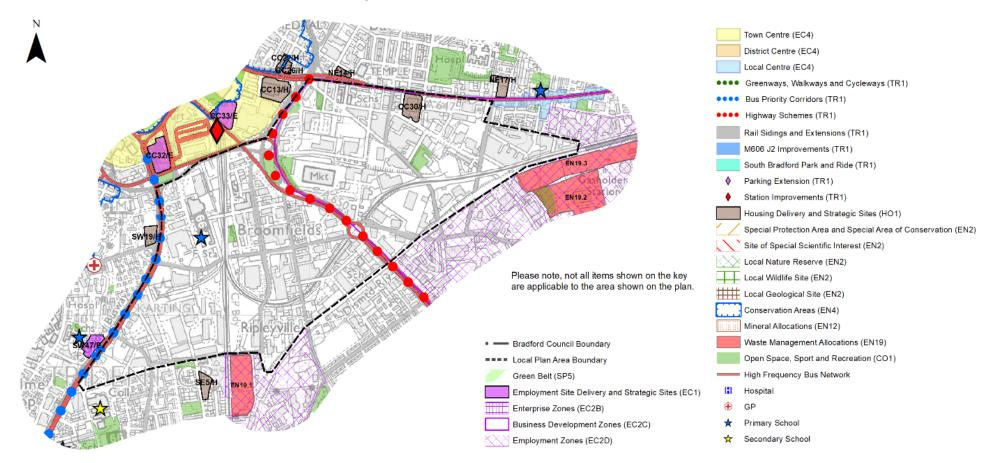
The area is located between major road connections and intersections and has the railway line running through the centre. Connections are poor, both internally within the neighbourhood and in terms of its links to its surroundings and the wider city centre. The quality of the public realm, does not create an environment that would encourage people to walk or cycle.

The traditional industrial sector is experiencing change and with the delivery of community focussed developments and major plans for a future city centre NPR station the area will transform into an area that will provide new business opportunities and an environment for sustainable urban living.

Given the potential for strategic infrastructure investment (NPR and MRT) this area has been designated as a strategic 'broad location for growth' which will look to accommodate around 2,500 new homes, business, commercial and community uses together with supporting infrastructure. With new strategic public transport infrastructure being delivered in this areas through the NPR and MRT programmes, there is ample opportunity for developments to be clustered around these interchange stations, offering density through transit-oriented development. Key strategic growth directions include:

- The delivery of a new city centre NPR station resulting in major change including major improvements to pedestrian and cycle connections to and from the city centre.
- Longer term residential development of 2500 homes and new open space and greenery to improve biodiversity
- Commercial and community uses appropriate to a city centre location.
- New buildings which define the edge of Croft Street and provide a positive gateway to the city from the road and railway and streetscape improvements to Nelson Street to improve access to the Rainbow Primary School and other improved pedestrian links from the city centre
- Streetscape improvements to Nelson Street to improve access to the new Rainbow Primary School. Improved pedestrian links from the Interchange to the Britannia Street sites
- Reduce severance and impact of major highways including Wakefield Road. Enhancements to Croft Street including improved pedestrian/cyclist crossings, active ground floor uses, and new landscape/greenery to improve biodiversity.

## Local Area Plan - The Southern Gateway



# **Consultation Question 68**

Local Area Strategy and Plan - The Central Civic, Business and Leisure District

Q. Please provide any comments you may have on the area strategy?

If you have an alternative to the approaches undertaken, please provide further details and evidence in support.

# **Consultation Question 69**

Local Area Strategy and Plan - Foster Square, Little Germany and Cathedral Quarter

Q. Please provide any comments you may have on the area strategy?

If you have an alternative to the approaches undertaken, please provide further details and evidence in support.

# **Consultation Question 70**

Local Area Strategy and Plan - Top of Town- City Village Neighbourhood

Q. Please provide any comments you may have on the area strategy?

If you have an alternative to the approaches undertaken, please provide further details and evidence in support.

# **Consultation Question 71**

Local Area Strategy and Plan - Goitside

Q. Please provide any comments you may have on the area strategy?

If you have an alternative to the approaches undertaken, please provide further details and evidence in support.

# **Consultation Question 72**

Local Area Strategy and Plan - The Learning Quarter

Q. Please provide any comments you may have on the area strategy?

If you have an alternative to the approaches undertaken, please provide further details and evidence in support.

# **Consultation Question 73**

Local Area Strategy and Plan - The Southern Gateway

Q. Please provide any comments you may have on the area strategy?

If you have an alternative to the approaches undertaken, please provide further details and evidence in support.

# **Preferred Site Allocations and Site Pro Formas**

5.1.50 The preferred site allocations for Bradford City Centre for both commercial and housing are detailed below in Tables A and B. These tables are subsequently followed by site pro formas for each preferred site allocation proving a summary of key site information and characteristics.

Site Ref	Site Name	Туре	Site Area (Gross Hectares)	Local Area
CC31/E	Prince's Way	Mixed	0.4	CCBL
CC32/E	Former Jacobs Well, Nelson Street	Brownfield	1.01	CCBL
CC33/E	Vicar Lane	Brownfield	0.86	CCBL
Total			2.27ha	

### Table A: Bradford City Centre Commercial Sites - Preferred Allocations

### Table B: City Centre Housing & Mixed Use Sites - Preferred Allocations

Site Ref	Site Name	Dwellings / Other Uses	Local Area		
CC1/H	Fulton Street/Sunbridge Rd	Fulton Street/Sunbridge Rd 100			
CC2/H	Former Bee Hive Mills, Smith Street	200	Goitside		
CC3/H	Listerhills Road	250	Goitside		
CC4/H	Cathedral Quarter B	50	FLC		
CC5/H	Sun Street	FLC			
CC6/H	Midland Mills, Valley Road	FLC			
CC7/H	Thornton Rd south	300	Goitside		
CC8/H	179 Sunbridge Rd	50	Goitside		
CC9/H	Tetley Street 10		Top of Town		
CC10/H	Land and buildings south of 75 Sunbridge Rd		Goitside		
CC11/H	Wigan Street	Goitside			
CC12/H	Top of Town, City Village	Top of Town			

CC13/H	George Street B	200	CCBL	
CC14/H	Thornton Road/Water Lane	40	Goitside	
CC15/H	Area West of Valley Rd	300	FLC	
CC16/H	North Brook Street/Valley Rd	300	FLC	
CC17/H	Highpoint	87	Top of Town	
CC18/H	Buildings on Canal Road and Bolton Road	154	FLC	
CC19/H	16-18 Mill Street	27	FLC	
CC20/H	Thornton Rd north	80	Goitside	
CC21/H	Burnett Street Car Park	60	FLC	
CC22/H	East Parade	50	FLC	
CC23/H	Land West of Wharf Street	100	FLC	
CC24/H	Cathedral Quarter A	90	FLC	
CC25/H	Land rear of Cathedral House	20	FLC	
CC26/H	Gate Haus 2	20	FLC	
CC27/H	Stone Street	20	Top of Town	
CC28/H	Land and buildings east of Grattan Rd	80	Goitside	
CC29/H	Former college Old Building, Great 190		Learning Quarter	
CC30/H	496 Leeds Road 70 Sou Gat			
Total		3893		

Note: Some sites have received planning approval since 1<sup>ST</sup> April 2020

# **Consultation Question 74**

### **Bradford City Centre Site Allocations and Site Pro Formas**

The Local Plan sets out a series of preferred site allocations. If you wish to make representations on any of the sites proposed, please provide site reference and feedback under this question. If you wish to propose an additional or alternative site(s) to the preferred allocations listed, please also provide a plan with a red line and any further details in support.

#### **Preferred Option Site Details:**

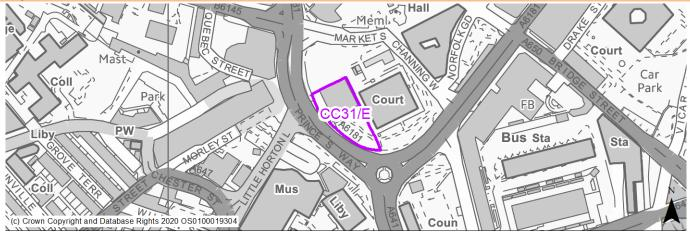
Site reference: CC31/E

**Site name:** Prince's Way / One City Park

Site location:Regional City - Bradford City CentreWard:City

**Site description:** Prime city centre brownfield regeneration site.

#### Map:



#### **Allocation Details:**

Proposed allocation:	Mixed Use	Site area (Gross) (ha):	1.30	
Use Class:	Class E	Delivery timescales:	2020-25	
Ownership:	Public	Green Belt:	No	
Type (PDL/Greenfield):	PDL - 100%	Flood Zone:	Flood Zone 1 - low risk of flooding.	
Potential site access:		Public Transport Accessibility:		
City Control site. There are two evicting econocide to the		Due Stee within 400m Frequent coming (Within 200m of		

City Centre site - There are two existing accesses to the site from Princes Way and from Hall Ings via a ramp leading to a basement car park. The access from Hall Ings would be acceptable for the redevelopment. Any access from Princes Way would be unacceptable and the existing access would need to be closed with full face kerbing and the footway reinstated.

postmedieval period to the 18th century, depending

upon whether new build on a different footprint to

the existing building is envisaged.

Bus Stop within 400m Frequent service / Within 800m of Rail Station

Impact Assessments:				
SA:	Site has been subject to a recent Sustainability Appraisal (SA) as part of the Area Action Plan process, for additional appraisal commentary please see the site reference within the Sustainability Appraisal accompanying the Local Plan.			
HRA:	This site is beyond the zones of influence of the South Pennine Moors SPA/SAC and is therefore unlikely to have any significant effects, a HRA is not required.			
Green Belt:	N/A – Site not within the Green Belt.			
Site Assessm	ent:			
<b>Constraints</b> a	Constraints and Opportunities: Development considerations:			
<ul> <li>Constraints and Opportunities:</li> <li>Carry forward City Centre AAP commercial site.</li> <li>The site is located within the City Centre Conservation Area.</li> <li>Site identified as part of the GI opportunity corridors.</li> <li>Close proximity to Grade 1 listed City Hall.</li> <li>Part of this site may contain pockets of important and significant archaeological remains from the</li> </ul>		<ul> <li>Prime anchor site / location which will require a high quality design solution.</li> <li>The public realm should be designed as an extension of city park with the buildings set within the landscape. The design of the proposed office development will be expected to comply to BREEAM 'Excellent', where viable and feasible to do so.</li> </ul>		

• The proposed office development within the No.1 City Park will be of high- quality contextual design that responds sensitively to its setting adjacent to the Grade I Listed City Hall and its location within the City Centre Conservation Area. The height of any buildings will not compromise the dominance of the City Hall buildings or harm key views and vistas of the building. Where possible, opportunities should be taken to open up new views of the City Hall.
Pedestrian connectivity through the site and links to

- Pedestrian connectivity through the site and links to wider public realm.
- Public realm, open space and GI strategy.
- The buildings should respond to the setting of City Park in terms of their scale and appearance, and they should interact with it at ground floor level with active uses such as restaurants and cafes.
- Developer appointed.

### **Conclusion / Summary:**

Prime city centre site which presents an opportunity to deliver commercial and office space of a high quality. Wider public realm and integration strategy required as part of city masterplanning.

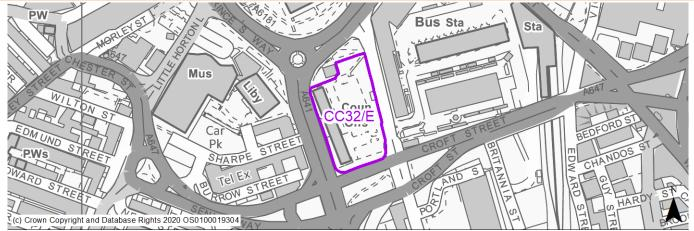
### Preferred Option Site Details:

Site reference: CC32/E Site name: Former Jacobs Well, Nelson Street

Site location: Regional City - Bradford City Centre Ward: City

**Site description:** Prime city centre brownfield regeneration site.

#### Map:



Allocation Details:					
Proposed all	ocation:	Mixed Use	Site area (Gross) (ha):	1.10	
Use Class:		Class E	Delivery timescales:	2025-30	
Ownership:		Public	Green Belt:	No	
Type (PDL/G	reenfield):	PDL - 100%	Flood Zone:	Primarily Flood Zone 1 - low risk of flooding - Area of Flood Zone 2 to south eastern edge (13%).	
Potential site	e access:		Public Transport Accessibility:		
The site is currently accessed off Nelson Street close to its junction with the A641 Croft Street and the Interchange access. Consequently there are conflicting vehicular manoeuvres close to a major signalised junction with adverse impact on pedestrians and public transport. The proposal provides an opportunity to move the site access further north on Nelson Street thereby minimising conflicting traffic manoeuvres at the signal junction. This would also provide a better access to any proposed under croft car parking due to the level difference between the site and Nelson Street at this location		Bus Stop within 400m Frequent service / Within 800m of Rail Station			
Impact Asses	ssments:				
SA:	SA: Site has been subject to a recent Sustainability Appraisal (SA) as part of the Area Action Plan process, for additional appraisal commentary please see the site reference within the Sustainability Appraisal accompanying the Local Plan.			•	
HRA:	unlikely to have any significant effects, a HRA is not required.				
Green Belt:	Green Belt: N/A – Site not within the Green Belt.				
Site Assessment:					
Constraints and Opportunities:			Development considerations:		
Carry forward City Centre AAP commercial site.			• The site is surrounded by prominent streets on all four		

• Site identified as part of the GI opportunity corridors.

• The site is surrounded by prominent streets on all four sides and the buildings will need to respond positively to all these, in terms of defining the edge of the

streets, animating them at ground floor level, and providing visual interest.

- Active uses should be located on the key pedestrian routes at ground level, particularly Nelson Street.
- The scale of the development should be appropriate in relation to surrounding buildings and the enclosure of the street space but it should not detract from views of City Hall.
- Public realm, open space and GI strategy.

#### **Conclusion / Summary:**

Prime city centre site which presents an opportunity to deliver commercial and office space of a high quality. Wider public realm and integration strategy required as part of city masterplanning.

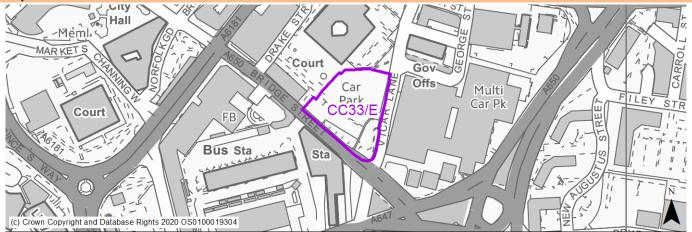
#### Preferred Option Site Details:

Site reference: CC33/E Site name: Exchange Court / Vicar Lane

Site location:Regional City - Bradford City CentreWard:City

**Site description:** Prime city centre brownfield regeneration site.

#### Map:



Allocation Details:				
Proposed all	ocation:	Mixed Use	Site area (Gross) (ha):	0.68
Use Class:		Class E	Delivery timescales:	2030-35
Ownership:		Public	Green Belt:	No
Type (PDL/G	reenfield):	PDL - 100%	Flood Zone:	Flood Zone 1 - low risk of flooding.
Potential site	e access:		Public Transport Accessibility:	
While the existing site access at Vicar Lane already serves a large car park and therefore should be acceptable, there is some concern as visibility in the critical direction to the right when emerging from the site is poor and there is no footway across the site frontage on Vicar Lane.		Bus Stop within 400m Frequent service / Within 800m of Rail Station		
Impact Asses	sments:			
SA: Site has been subject to a recent Sustainability Appraisal (SA) as part of the Area Action Plan process for additional appraisal commentary please see the site reference within the Sustainability Appraisa accompanying the Local Plan.			-	
HRA:	This site is beyond the zones of influence of the South Pennine Moors SPA/SAC and is therefore unlikely to have any significant effects, a HRA is not required.			
Green Belt:	Green Belt: N/A – Site not within the Green Belt.			
Site Assessment:				
Constraints and Opportunities:		Development considerations:		
<ul><li>Carry forward City Centre AAP commercial site.</li><li>Site identified as part of the GI opportunity corridors.</li></ul>		<ul> <li>Consideration should be given to how the development of the site could better connect and</li> </ul>		

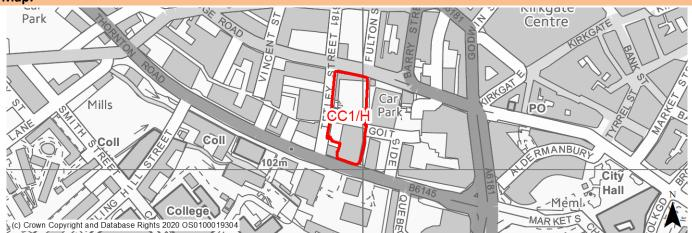
- The site lies within the City Centre Conservation Area and adjacent to the Grade II Listed Victoria Hotel.
- Consideration should be given to how the development of the site could better connect and integrate The Leisure Exchange with the main part of the City Centre.
- Strong building lines and positive frontages should be created to Bridge Street, Exchange Square and Vicar Lane to define and provide visual interest to the streets/public spaces.
- A new area of public realm should be created which provides a setting for the buildings and a pedestrian link between Exchange Square and Vicar Lane.

- Active uses should be provided at ground floor level facing onto Exchange Square.
- The potential of opening the partially built pedestrian route under Bridge Street between the site and the Interchange should be explored.

Prime city centre site which presents an opportunity to deliver commercial, office and other uses of a high quality. Wider public realm and integration strategy required as part of city masterplanning.

## Preferred Option Site Details: Site reference: CC1/H Site name: Fulton Street/Sunbridge Road Site location: Regional City of Bradford - City Centre Ward: City Ward Site description: The site consited of former mill buildings and warehousing, before being demolished and cleared, and is now a vacant plot. warehousing, before being demolished and cleared, and is now a vacant plot.





#### Allocation Details:

Allocation Details:				
Proposed allocation:		Housing	SHLAA reference:	CC/001
Indicative no. dwellings:		100	Site area (Gross) (ha):	0.50
Ownership:		Private	Delivery timescales:	Developable (6-11 years)
Type (PDL/G	reenfield):	PDL	Green Belt:	No
Flood Zone:		Flood Zone 1 with small area Flo	od Zone 2 to the south o	f the site.
<b>Potential site</b>	e access:		<b>Public Transport Access</b>	ibility:
·			Site within 400m of a bus stop and 800m of a rail station.	
Impact Asses	Impact Assessments:			
SA:	Site has been subject to a recent Sustainability Appraisal (SA) as part of the Area Action Plan process, for additional appraisal commentary please see the site reference within the Sustainability Appraisal accompanying the Local Plan.			
HRA:	This site is beyond the zones of influence of the South Pennine Moors SPA/SAC and is therefore unlikely to have any significant effects, a HRA is not required.			
Green Belt:	N/A - Site not within the Green Belt.			
Site Assessment:				

#### **Constraints and Opportunities: Development considerations:** The site lies within the Goitside Conservation Area and Development should contribute to improvements to the there is a Grade II listed building adjacent to its northpublic realm and pedestrian environment on Thornton eastern corner. Road and Sunbridge Road. The scale and design of new development should The site should be developed as two separate city blocks respond sensitively to the surrounding historic context either side of the route of the Goit which flows under the and safeguard the character and setting of the adjacent site. The Goit would be a new public route and area of public listed building. Air quality issues should be assessed and fully mitigated. realm, including a new square or courtyard, which could Steep site with significant level differences between the reveal the water flowing underneath by way of northern and southern boundary. decorative grills or transparent surfaces. Thornton Road to the southern boundary is a significant New buildings should respond to the existing scale of arterial road into Bradford. buildings in this part of the Goitside and should

Prominent site in Goitside where redevelopment presents opportunity to deliver residential development that completes the building line and provides frontages onto the street. Opportunity to create public realm around the Goit which runs through the site.	<ul> <li>contribute to the overall character of buildings stepping up the hillside.</li> <li>The buildings should repair the building line and provide strong frontages to the streets.</li> <li>There could be opportunity to introduce mixed use at ground floor level on Thornton Road and Sunbridge Road and also around the Goitside square/courtyard.</li> <li>Development will be required to minimise traffic generation and incorporate a travel plan taking into account the adjacent core public transport, cycling and walking networks.</li> <li>Development proposals should be accompanied by a Transport Assessment detailing access and service arrangements and connectivity to the wider highway network.</li> </ul>
--	---

The site was previously allocated for residential use in the City Centre AAP (V1.7). This is a sustainably located brownfield site within the settlement boundary which will deliver approximately 100 residential units.

Site reference: CC2/H Site name: Former Bee Hive Mills, Smith Street

**Site location:** Regional City of Bradford - City Centre **Ward:** City Ward

**Site description:** The site is currently vacant following the demolition of the former Bee Hive Mills. Site currently part in use as for variety of business uses and part vacant.





Allocation Details:				
Proposed allocation:	Housing	SHLAA reference:	CC/007	
Indicative no. dwellings:	200	Site area (Gross) (ha):	0.76	
Ownership:	Private	Delivery timescales:	Developable (6-11 years)	
Type (PDL/Greenfield):	PDL	Green Belt:	No	
Flood Zone:	Flood Zone 1 and Flood Zone 2 flood risk within site.	o north of site. Areas of medium/high surface water		
Potential site access:		Public Transport Access	ibility:	
Any vehicular access sho and not from Smith Stree	uld be from Tumbling Hill Street et or Thornton Road.	Site within 400m of a bu a rail station (Bradford I	is stop and just beyond 800m of nterchange).	
Impact Assessments:				
for additio	A: Site has been subject to a recent Sustainability Appraisal (SA) as part of the Area Action Plan proces for additional appraisal commentary please see the site reference within the Sustainability Appraisa accompanying the Local Plan.			
	<b>HRA:</b> This site is beyond the zones of influence of tunlikely to have any significant effects, a HRA		SPA/SAC and is therefore	
Green Belt: N/A - Site r	ot within the Green Belt.			
Site Assessment:				
<b>Constraints and Opportu</b>	inities:	<b>Development considerat</b>	tions:	
<ul> <li>The site is currently being proposed for a residential allocation, which may include student living as an expansion of the University accommodation.</li> <li>The allocation will look for on site provision of convenience retail and leisure use.</li> <li>Part of the site is located with Flood Zone 2.</li> <li>The site is suitable for a tall building which is high quality and distinctive in terms of its massing, appearance and materials.</li> <li>The site is located on the edge of the city centre and therefore the development would be required to minimise traffic generation and incorporate a travel</li> </ul>		<ul> <li>A new area of public s Thornton Road frontag watercourse of Bradfo and soft and hard land</li> <li>Active ground floor fro facing onto the new ar</li> <li>Development proposa Transport Assessment</li> </ul>	ecific Flood Risk Assessment. pace should be created on the ge alongside the open ord Beck, including new trees lscape. ontages should be provided	

plan taking into account the adjacent core public transport, cycling and walking networks.

#### **Conclusion / Summary:**

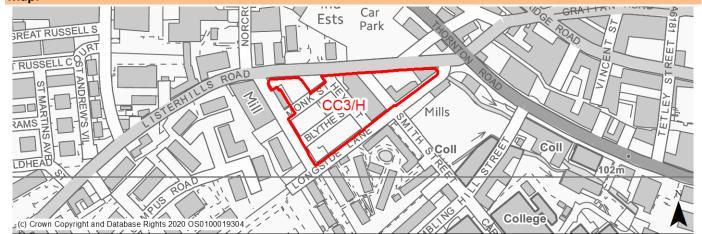
Now a slightly smaller site was previously allocated for residential use in the City Centre AAP (V1.6). This is a sustainably located brownfield site within the settlement boundary which will deliver approximately 200 residential units.

Site reference: CC3/H

Site name: Listerhills Road

Site location:Regional City of Bradford - City CentreWard:City Ward

**Site description:** The site is currently occupied by a number of industrial / mill units and a surface car park. **Map:** 



Allocation Details:					
Proposed allocation:	Mixed Use	SHLAA reference:	CC/011		
Indicative no. dwellings:	250	Site area (Gross) (ha):	1.32		
Ownership:	Private	Delivery timescales:	Developable (6-11 years)		
Type (PDL/Greenfield):	PDL	Green Belt:	No		
Flood Zone:	Flood Zone 1				
Potential site access:		Public Transport Accessibility:			
Any vehicular access should be from Richmond Road, Longside Lane and Hey Street. There should be no new access from Listerhills Road.		Site within 400m of a bus stop and just beyond 800m of a rail station (Bradford Interchange).			
Impact Assessments:					
for addition	Site has been subject to a recent Sustainability Appraisal (SA) as part of the Area Action Plan process, for additional appraisal commentary please see the site reference within the Sustainability Appraisal accompanying the Local Plan.				

### **HRA:** This site is beyond the zones of influence of the South Pennine Moors SPA/SAC and is therefore unlikely to have any significant effects, a HRA is not required.

**Green Belt:** N/A - Site not within the Green Belt.

design.

Site Assessment:	
Constraints and Opportunities:	Development considerations:
<ul> <li>The site is located on the edge of the city centre and therefore the development would be required to minimise traffic generation and incorporate a travel plan taking into account the adjacent core public transport, cycling and walking networks.</li> <li>New buildings should respond positively to the surrounding streets and should include a strong feature at the server of Listerbills Boad and Longeide</li> </ul>	<ul> <li>The site is suitable for residential led mix use, with ancillary leisure and retail uses.</li> <li>Development proposals should be accompanied by Transport Assessment detailing access and service arrangements and connectivity to the wider highway network.</li> <li>A pedestrian crossing facility should be provided on Listerbille panel.</li> </ul>
<ul> <li>feature at the corner of Listerhills Road and Longside Lane.</li> <li>The lower part of the site (south of Smith Street) is suitable for tall buildings of high quality, distinctive</li> </ul>	Listerhills Road.

• The site includes a number of existing industrial buildings some of which make a positive contribution to the character of the area in terms of their layout, scale and appearance. These could be retained and refurbished alongside new infill development. There is scope to reduce parking provision in recognition of the sites accessibility and proximity to public transport facilities.

#### **Conclusion / Summary:**

The site was previously allocated for residential use in the City Centre AAP (V1.3). This is a sustainably located brownfield site within the settlement boundary, which will deliver approximately 250 residential units.

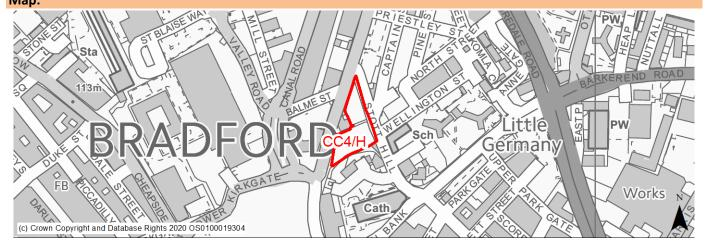
Site reference:

CC4/H Site name:

Site name: Cathedral Quarter B

Site location: Regional City of Bradford - City Centre Ward: City Ward

**Site description:** The site consists of a mixture of surface car parks, and vacant former primary school. **Map:** 



Allocation Details:				
Proposed allocation:	Housing	SHLAA reference:	CC/018	
Indicative no. dwellings:	50	Site area (Gross) (ha):	0.30	
Ownership:	Private	Delivery timescales:	Developable (6-11 years)	
Type (PDL/Greenfield): Mixed		Green Belt:	No	
Flood Zone: Flood Zone 1				
Potential site access:		Public Transport Accessibility:		
Primary vehicular access should be from Bolton Road.		Site within 400m of a bus stop and 800m of a rail station.		

Impact Asses	Impact Assessments:			
SA:	Site has been subject to a recent Sustainability Appraisal (SA) as part of the Area Action Plan process, for additional appraisal commentary please see the site reference within the Sustainability Appraisal accompanying the Local Plan.			
HRA:	This site is beyond the zones of influence of the South Pennine Moors SPA/SAC and is therefore unlikely to have any significant effects, a HRA is not required.			
Green Belt:	N/A - Site not within the Green Belt.			

Site Assessment: **Constraints and Opportunities: Development considerations:** • Bolton Road is a key route into the city centre and • The scale and design of new development should new development should define the edge of the respond sensitively to the surrounding historic context, and safeguard the character and setting of street, be of an appropriate scale and provide active frontages at ground floor level. the adjacent Listed Building. The site is adjacent a Listed Building and lies within • The site is located in the city centre and therefore the development would be required to minimise traffic the Cathedral Precinct Conservation Area. generation and incorporate a travel plan taking into account the adjacent core public transport, cycling and walking networks.

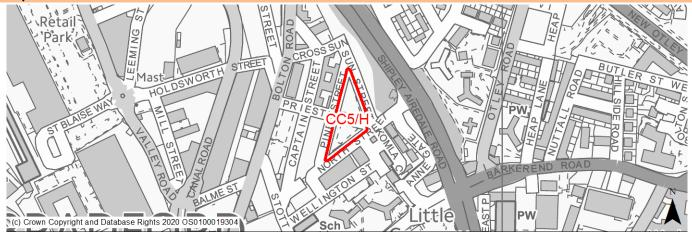
#### **Conclusion / Summary:**

The site was previously allocated for residential use in the City Centre AAP (CH1.3). This is a sustainably located part brownfield site within the settlement boundary, which would deliver an estimated 50 dwellings.

Site reference:CC5/HSite name:Sun StreetSite location:Regional City of Bradford - City CentreWard:City Ward

**Site description:** The site consists of a mixture of surface car parks.

#### Map:



Allocation Details:					
Proposed all	ocation:	Housing	SHLAA reference:	CC/020	
Indicative no. dwellings:		60	Site area (Gross) (ha):	0.33	
Ownership:		Private	Delivery timescales:	Developable (6-11 years)	
Type (PDL/G	reenfield):	Mixed	Green Belt:	No	
Flood Zone:		Flood Zone 1			
Potential sit	e access:		Public Transport Accessibility:		
Primary vehi Pine Street.	cular access s	should be from Sun Street and	Site within 400m of a bu a rail station (Bradford In	s stop and just beyond 800m of nterchange).	
Impact Asse	ssments:				
SA: Site has been subject to a recent Sustainabili for additional appraisal commentary please s accompanying the Local Plan.				•	
HRA:		beyond the zones of influence of nave any significant effects, a HR		SPA/SAC and is therefore	
Green Belt:	N/A - Site n	ot within the Green Belt.			
Site Assessm	ient:				
<b>Constraints</b>	and Opportu	nities:	Development considerat	ions:	
<ul> <li>The site is located in the city centre and therefore the development would be required to minimise traffic generation and incorporate a travel plan taking into account the adjacent core public transport, cycling and walking networks.</li> <li>The layout and scale of the buildings should respond to the sloping nature of the site.</li> <li>It is likely that lower buildings (e.g. 3 storeys) will be most appropriate.</li> <li>The scale and design of new development should respond sensitively to the surrounding historic context, and safeguard the character and setting of the nearby Listed Buildings</li> </ul>		former Bradford Colleg east of this site remain landmark.	s should be a maximum 1 in 15,		

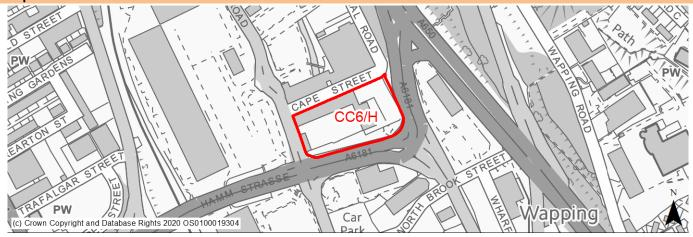
• Explore the potential for new public spaces to be created at corner of Stott Hill and top of North Street.

#### Conclusion / Summary:

The site was previously allocated for residential use in the City Centre AAP (CH1.4). This is a sustainably located site within the settlement boundary which will deliver approximately 60 residential units.

Preferred Option Site Details:					
Site reference:	CC6/H	Site name:	Midland	Mills, V	'alley Road
Site location:	Regional City of Br	adford - City	Centre	Ward:	City Ward
Site description:	The site is located in the upper east side of the city, and contains 3 Grade II listed mill buildings opposite Conditioning House which is currently in the process of being redeveloped to residential.				
Man					





#### **Allocation Details:**

Proposed all	location: Housing		SHLAA reference:	CC/022
Indicative no. dwellings: 200		Site area (Gross) (ha):	0.95	
Ownership:		Private	Delivery timescales:	Developable (6-11 years)
Type (PDL/G	reenfield):	PDL	Green Belt:	No
Flood Zone:		Flood Zone 2 and Flood Zone 3		
<b>Potential site</b>	e access:		<b>Public Transport Access</b>	ibility:
Primary vehicular access should be from the existing access point on Valley Road. A second vehicular access from Cape Street/Old Canal Road may also be needed to serve part of the site segregated by the Bradford Canal alignment.			a rail station (Bradford F	is stop and just beyond 800m of forster Square).
Impact Asses	ssments:			
SA:	Site has been subject to a recent Sustainability Appraisal (SA) as part of the Area Action Plan process, for additional appraisal commentary please see the site reference within the Sustainability Appraisal accompanying the Local Plan.			
HRA:	This site is beyond the zones of influence of the South Pennine Moors SPA/SAC and is therefore unlikely to have any significant effects, a HRA is not required.			
Green Belt:	N/A - Site not within the Green Belt.			

Site Assessment:

Constraints and Opportunities:	Development considerations:
The site contains 3 Grade II listed mill buildings.	The Grade II listed mill will require archaeological
• The site is currently located with Flood Zone 2 and 3a.	recording before conversion.
The landscaped verge alongside Hamm Strasse could	<ul> <li>Any planning application on this site must be</li> </ul>
be retained but remodelled to integrate better with	supported by a site-specific Flood Risk Assessment.
development on the site and provide useable space.	• Any development should involve the conversion of the
This could include improving the pedestrian	listed mill buildings on site.
environment alongside the city centre ring road,	Communal open space for residents should be
possibly introducing new tree planting along the edge	provided along the proposed route of the canal and
of the footway.	also over the line of the Beck.

- There are opportunities for new buildings of a similar scale to the existing which positively address the edges of the site including Hamm Strasse and Canal Road.
- Car parking could be provided underneath any new buildings.

The site was previously allocated for residential use in the City Centre AAP (CH1.13). This is a sustainably located mixed site within the settlement boundary which will deliver approximately 200 residential units.

Preferred Option Site Details:				
Site reference:	СС7/Н	Site name:	Thornton Road south	
Site location:	Regional City of Br	adford - City	Centre Ward: City Ward	
Site description:	The site was previously occupied by the Bradford Gas Works and Listerhills Foundry. Since the decommissioning of the works and demolition of the foundry, the site has operated as a surface car park and car repairs.			
Map:				



#### **Allocation Details:**

Proposed allocation:	Mixed Use	SHLAA reference:	CC/024	
Indicative no. dwellings:	300	Site area (Gross) (ha):	1.54	
Ownership:	Private	Delivery timescales:	Developable (6-11 years)	
Type (PDL/Greenfield):	PDL	Green Belt:	No	
Flood Zone:	Flood Zone 2			
Potential site access:		Public Transport Accossibility:		

Potential site access: The site is bounded by Thornton Road and Listerhills

Road and therefore vehicular access should be considered from both of these roads. Access at Thornton Road should be positioned at same location as existing car park access. The location of any access on Listerhills Road will be dependent on achieving a level access as a there is a level difference between the site and Listerhills Road.

#### **Public Transport Accessibility:**

Site within 400m of a bus stop and just beyond 800m of a rail station (Bradford Forster Square).

RUdu.					
Impact Assessments:					
SA:	Site has been subject to a recent Sustainability Appraisal (SA) as part of the Area Action Plan process, for additional appraisal commentary please see the site reference within the Sustainability Appraisal accompanying the Local Plan.				
HRA:	This site is beyond the zones of influence of the South Pennine Moors SPA/SAC and is therefore unlikely to have any significant effects, a HRA is not required.				
Green Belt:	N/A - Site not within the Green Belt.				
Site Assessment:					
<b>Constraints</b> a	Constraints and Opportunities: Development considerations:				

Constraints and Opportunities:	Development considerations:
<ul> <li>The site is located on the edge of the city cent</li> </ul>	re and • Any redevelopment of the site should create an iconic
therefore the development would be required	to gateway to the city centre, including a landmark
minimise traffic generation and incorporate a	travel building at the corner of Thornton Road/Listerhills
plan taking into account the adjacent core pu	blic Road.
transport, cycling and walking networks.	<ul> <li>The site is suitable for tall buildings of high quality,</li> </ul>
<ul> <li>The site is currently located with Flood Zone 2</li> </ul>	. distinctive design.

	<ul> <li>Any development should respond to the aspiration to create a linear green park along the Thornton Road corridor, possibly incorporating water features.</li> <li>The buildings should provide positive frontages to the surrounding streets, particularly to Thornton Road and Listerhills Road.</li> <li>A Masterplan will be required to establish the design framework and principles for the site.</li> <li>Any planning application on this site must be supported by a site-specific Flood Risk Assessment.</li> <li>The site is located in the city centre and therefore the development would be required to minimise traffic generation and incorporate a travel plan taking into account the adjacent core public transport, cycling and walking networks.</li> </ul>
--	--

The site was previously allocated for residential use in the City Centre AAP (V1.2). This is a slightly larger site, sustainably located where residential led mixed site within the settlement boundary which will deliver approximately 300 residential units.

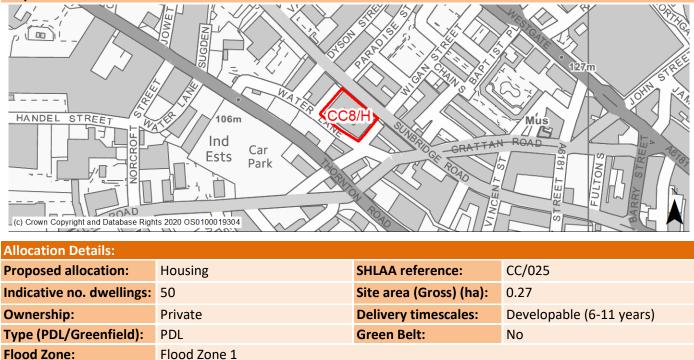
Site reference: CC8/H Site location: Region

#### Site name: 179 Sunbridge Road

tion: Regional City of Bradford - City Centre Ward: City Ward

**Site description:** The site consists of mostly vacant warehouse and mill buildings located between Sunbridge Road and Water Lane. The site is on a steep gradient.





**Potential site access:** 

Impact Assessments

The site can be accessed from the surrounding road network.

Public Transport Accessibility: Site within 400m of a bus stop and 800m of a rail station (Bradford Forster Square).

SA:	See individual Sustainability Appraisal site comment in the accompanying report.
HRA:	This site is beyond the zones of influence of the South Pennine Moors SPA/SAC and is therefore

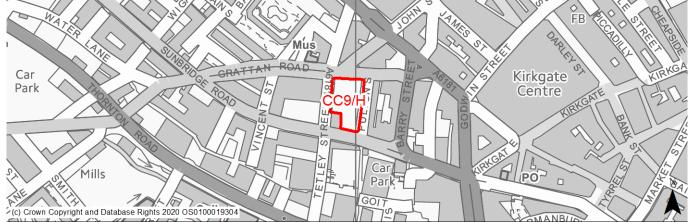
unlikely to have any significant effects, a HRA is not required.

**Green Belt:** N/A - Site not within the Green Belt.

Site Assessment:	
Constraints and Opportunities:	Development considerations:
<ul> <li>The site is located in the Goitside conservation area and is a key unlisted building with heritage value.</li> <li>Air quality impacts (Sunbridge Road).</li> </ul>	<ul> <li>Any development should involve the retention and conversion of the Laconia building which is of architectural and heritage value and should be retained and converted.</li> <li>Any conversion should maintain the traditional features and details of this key unlisted building.</li> <li>Development proposals should respond sensitively to the surrounding historic context and safeguard the character and setting of adjacent listed buildings and conservation area.</li> <li>Development will be required to minimise traffic generation and incorporate a travel plan taking into account the adjacent core public transport, cycling and walking networks.</li> </ul>

This is a sustainably located brownfield site within the settlement boundary.

Preferred Option Site Details:							
Site reference:	CC9/H	Site name:	Tetley St	treet			
Site location:	Regional City of Br	adford - City	Centre	Ward:	City Ward		
Site description:	<b>escription:</b> The site currently consists of vacant land and a surface car park off Tetley Street. The site slopes upwards from south to north.						
Map:							
		Not his			S	S 11/0	I'm cl



Allocation Details:				
Proposed allocation:	Housing	SHLAA reference:	CC/026	
Indicative no. dwellings:	100	Site area (Gross) (ha):	0.24	
Ownership:	Private	Delivery timescales:	Developable (6-11 years)	
Type (PDL/Greenfield):	PDL	Green Belt:	No	
Flood Zone:	Flood Zone 1			
Potential site access:		Public Transport Accessibility:		

There is scope to reduce parking provision in recognition Site within 400m of a bus stop and 800m of a rail station of the sites accessibility and proximity to public transport (Bradford Interchange). facilities. Some basement or undercroft parking may be

acceptable w	vith access off Fulton Street.
Impact Asses	ssments:
SA:	Site has been subject to a recent Sustainability Appraisal (SA) as part of the Area Action Plan process, for additional appraisal commentary please see the site reference within the Sustainability Appraisal accompanying the Local Plan.
HRA:	This site is beyond the zones of influence of the South Pennine Moors SPA/SAC and is therefore unlikely to have any significant effects, a HRA is not required.
Green Belt:	N/A - Site not within the Green Belt.

#### Site Assessment:

Constraints and Opportunities:	Development considerations:		
• The site is located in the Goitside conservation area	• The two existing key unlisted buildings on the edge of		
and the existing key unlisted buildings on site (Sun	the site – the cottage and The Sun – should be		
Hotel) should be retained.	incorporated into any scheme.		
Opportunity through redevelopment to improve	Active ground floor uses should be provided on the		
street frontage and associated public realm.	Sunbridge Road frontage and also along Grattan Road.		
<ul> <li>Significant scale of adjacent building.</li> </ul>	Development proposals should respond sensitively to		
• Site identified as part of wider city village masterplan	the surrounding historic context and safeguard the		
area.	character and setting of adjacent listed buildings and		
The site may contain pockets of important and	conservation area.		
significant archaeological remains from the medieval			

period to the 18th century.

- Significant level differences across site.
- The scale and form of new buildings should respond to the existing character of the area, in particular the way the buildings step up the hillside in the Goitside.

The revised site was previously allocated for residential use in the City Centre AAP (M1.5). This is a sustainably located brownfield site within the settlement boundary which will deliver approximately 100 residential units.

Preferred Option Site Details:						
Site reference:	CC10/H	Site name:	Land and building	s south of Sunbridge Ro	bad	
Site location:	Regional City of Br	adford - City	Centre Ward:	City Ward		
Site description:	The site consists o	f vacant and	underused wareho	ouse and mill buildings l	ocated betwee	n
	Sunbridge Road and Vincent Street.					
Map:						
Ind Ests P	ar ark		GRATTAN ROAD	A6181 S AL	Kirkga Cent	

PO

Mills

(c) Crown Copyright and Database Rights 2020 OS0100019304							
Allocation De	etails:						
Proposed all	ocation:	Housing	SHLAA reference:	CC/027			
Indicative no	. dwellings:	75	Site area (Gross) (ha):	0.58			
Ownership:		Private	Delivery timescales:	Developable (6-11 years)			
Type (PDL/G	reenfield):	PDL	Green Belt: No				
Flood Zone:		Flood Zone 1					
<b>Potential site</b>	e access:		Public Transport Access	ibility:			
The site can l	be accessed f	from the surrounding road	Site within 400m of a bu	s stop and 800m of a rail station			
network (Sur	nbridge Road	/Vincent Street).	(Bradford Forster Square	e).			
Impact Asses	Impact Assessments:						
SA:	See individual Sustainability Appraisal site comment in the accompanying report.						
HRA:							
0		nave any significant effects, a HR/	A is not required.				
Green Belt:	N/A - Site not within the Green Belt.						

Site Assessment:	
Constraints and Opportunities:	Development considerations:
<ul> <li>The site is located in the Goitside conservation area and adjacent three listed buildings.</li> <li>Historic unlisted mill buildings with architectural significance.</li> </ul>	<ul> <li>Any development should involve the conversion of the existing mill building.</li> <li>Development will be required to minimise traffic generation and incorporate a travel plan taking into account the adjacent core public transport, cycling and walking networks.</li> </ul>

#### Conclusion / Summary:

This is a sustainably located brownfield site within the settlement boundary, which will deliver approximately 75 residential units.

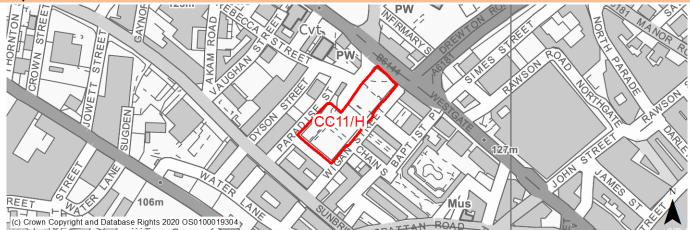
Site reference: CC11/H Site name: Wigan Street

Regional City of Bradford - City Centre Ward: City Ward

**Site description:** The site is currently used as a Council owned surface pay and display car park.

#### Map:

Site location:



Allocation Details:			
Proposed allocation:	Housing	SHLAA reference:	CC/037
Indicative no. dwellings:	120	Site area (Gross) (ha):	0.62
Ownership:	Council	Delivery timescales:	Developable (6-11 years)
Type (PDL/Greenfield):	PDL	Green Belt:	No
Flood Zone:	Flood Zone 2		
Potential site access:		Public Transport Accessibility:	
Any vehicular access should be from Wigan Street.		Site within 400m of a bus stop and 800m of a rail station (Bradford Forster Square).	

Impact Asses	ssments:
SA:	Site has been subject to a recent Sustainability Appraisal (SA) as part of the Area Action Plan process, for additional appraisal commentary please see the site reference within the Sustainability Appraisal accompanying the Local Plan.
HRA:	This site is beyond the zones of influence of the South Pennine Moors SPA/SAC and is therefore unlikely to have any significant effects, a HRA is not required.

**Green Belt:** N/A - Site not within the Green Belt.

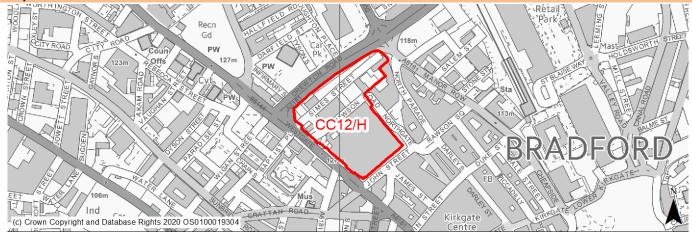
Site Assessment:	
Constraints and Opportunities:	Development considerations:
<ul> <li>Site immediately adjacent Goitside conservation area.</li> <li>Majority of adjacent properties 2.2 storage</li> </ul>	<ul> <li>The scale and building line of new development should help to repair the urban fabric of the area,</li> </ul>
<ul><li>Majority of adjacent properties 2-3 storeys.</li><li>Redevelopment provides opportunity to continue</li></ul>	particularly along Westgate, Wigan Street and
improvement to public realm and new high quality	Paradise Street.
high density housing, completed as part of Chain	<ul> <li>Active commercial uses should be provided at ground</li> </ul>
Street development.	floor level on the Westgate frontage.
• The existing surface car park, serves an important	<ul> <li>Site is appropriate for 2-3 storey townhouses and</li> </ul>
function in this locality and some replacement public	small apartment buildings.
parking should be incorporated into the development.	• The existing greenspace to east of site provides a
This could be achieved through TROs to create short	landscape buffer to Westgate and should be retained.
stay on street parking.	

#### **Conclusion / Summary:**

The site was previously allocated for residential use in the City Centre AAP (V1.4). This is a sustainably located brownfield site within the settlement boundary which will deliver approximately 120 residential units.

<b>Preferred Option</b>	Site Details:				
Site reference:	CC12/H	Site name:	City Villa	ge Top o	of Town
Site location:	Regional City of Br	radford - City	Centre	Ward:	City Ward
Site description:	The site consists o	f an enlarge	d site com	nprising	Simes Street Car Park, a Council owned and
	surface car park, t	he Oastler ce	entre and	associat	ed multi-storey car park. The site includes the
	remains of the Gra	ade II Listed S	Simes Stre	et Chap	el (Fountains Hall) and the United Reform Chapel,
	to the west of this	site.			

#### Map:



Allocation D	etails:			
Proposed all	ocation:	Housing	SHLAA reference:	CC/038
Indicative no	. dwellings:	500	Site area (Gross) (ha):	2.81
Ownership:		Council	Delivery timescales:	Developable (6-11 years)
Type (PDL/G	reenfield):	PDL	Green Belt:	No
Flood Zone:				
Potential site	e access:		Public Transport Access	ibility:
	ect access fro	from the surrounding road om Drewton Road would be	Site within 400m of a bu (Bradford Forster Square	is stop and 800m of a rail station e).
Impact Asses	ssments:			
SA: HRA: Green Belt:	for addition accompany This site is k unlikely to h	en subject to a recent Sustainabil al appraisal commentary please ing the Local Plan. beyond the zones of influence of nave any significant effects, a HR ot within the Green Belt.	see the site reference wit the South Pennine Moors	hin the Sustainability Appraisal
Site Assessm				
Constraints a	and Opportu	nities:	Development considerat	tions:
<ul> <li>Town Site</li> <li>Two listed includes th Grade II List west of this</li> <li>The site is</li> </ul>	buildings wi ne remains o sted Building is site, is also	cent the Goitside and the city	<ul> <li>significance of the two the former Simes Stree incorporated sensitive</li> <li>Some public parking sl development to make</li> <li>Any new development</li> </ul>	ly into any scheme. hould be incorporated into the up for some of the spaces lost.

quality of this prominent route.

- centre conservation area.
- Air quality noise issues.

- The site has an important frontage to Westgate and new development should help to repair the urban fabric along this route in terms of building line, scale and creating a strong corner feature at the junction with Drewton Road.
- Topography part of the site slopes significantly from North to South.
- Opportunity for new residential development with mix Active uses should be provided at ground floor level of apartments and townhouses with some active ground floor commercial uses.
- A Masterplan will be required to establish the design framework and principles for the site.
- The site is located in the city centre and therefore the development would be required to minimise traffic generation and incorporate a travel plan taking into account the adjacent core public transport, cycling and walking networks.
  - and improvements should be made to the surrounding public realm.

The site was previously allocated for residential use in the City Centre AAP (M1.1). This is a larger site which is sustainably located site within the settlement boundary which will deliver approximately 500 residential units following the relocation of the market to Darley Street.

<b>Preferred Option</b>	Site Details:				
Site reference:	CC13/H	Site name:	George S	Street B	
Site location:	Regional City of Br	adford - City	Centre	Ward:	City Ward
Site description:	Site previously occ currently in use as	• •		George St	treet Yorkshire Water Depot and Laboratory





Allocation D	etails:			
Proposed all	ocation:	Mixed Use	SHLAA reference:	CC/039
Indicative no	o. dwellings:	200	Site area (Gross) (ha):	1.19
Ownership:		Private	Delivery timescales:	Developable (6-11 years)
Type (PDL/G	reenfield):	PDL	Green Belt:	No
Flood Zone:		Flood Zone 1, Flood Zone 2 and	Flood Zone 3a.	
<b>Potential sit</b>	e access:		Public Transport Access	ibility:
	s from Leeds	cular access from George Street. Road is unlikely to be	Site within 400m of a bu (Bradford interchange).	s stop and 800m of a rail station
Impact Asse	ssments:			
SA: HRA:	for addition accompany This site is b	ite has been subject to a recent Sustainability Appraisal (SA) as part of the Area Action Plan process or additional appraisal commentary please see the site reference within the Sustainability Appraisal ccompanying the Local Plan. his site is beyond the zones of influence of the South Pennine Moors SPA/SAC and is therefore		
	unlikely to have any significant effects, a HRA is not required.			
Green Belt:	N/A - Site n	ot within the Green Belt.		
Site Assessm	nent:			
<b>Constraints</b>	and Opportu	nities:	<b>Development considerat</b>	tions:
	e site is curre	ntly located with Flood Zone % being located within Flood	and be of an appropria the surrounding street	uld define the edges of the site ate scale in terms of enclosing and responding to the historic ent Little Germany Conservation

 Improvements should be made to pedestrian provision along Leeds Road and Shipley Airedale Road.

<ul> <li>Any planning application on this site must be</li> </ul>
---

The site was previously allocated for mixed use in the City Centre AAP (B1.5). This is a sustainably located brownfield site within the settlement boundary which will deliver approximately 200 residential units.

#### Preferred Option Site Details: Site reference: CC14/H **Site name:** Thornton Road/Water Lane Regional City of Bradford - City Centre Ward: City Ward Site location: **Site description:** Level unused land - reduced to remove operational car wash. Map: NR 00 Lister Hills NO Hills CC14/H - 1 HANDEL STREET Mus LI . 106m h NORCROF Ind GRATTAN Car Ests Park ROAL RUSSELL S ĮZ

REET

SELL C8	t and Database Righ	ts 2020 OS0100019304		T T A C C C C C C C C C C C C C C C C C	
Allocation D					
Proposed all		Housing	SHLAA reference:	CC/042	
Indicative no		40	Site area (Gross) (ha):	0.22	
Ownership:		Private	Delivery timescales:	Developable (6-11 years)	
Type (PDL/G	reenfield):	PDL	Green Belt: No		
Flood Zone:		Flood Zone 1 and small area to e	east Flood Zone 2		
Potential site	e access:		Public Transport Access	ibility:	
Road. Any pr	The site has existing vehicular access from Thornton Road. Any proposed vehicular access from Water Lane would require the road to be brought up to adoptable				
Impact Asses	ssments:				
SA:	SA: Site has been subject to a recent Sustainability Appraisal (SA) as part of the Area Action Plan process, for additional appraisal commentary please see the site reference within the Sustainability Appraisal accompanying the Local Plan.				
HRA:		beyond the zones of influence of nave any significant effects, a HR/		SPA/SAC and is therefore	
Green Belt:	N/A - Site n	ot within the Green Belt.			
Site Assessm	ent:				
<b>Constraints</b> a	and Opportu	nities:	<b>Development considerat</b>	tions:	
designed t	all building. Jjoins the bo	ortunity for a new, sensitively undary of the Goitside	<ul> <li>pedestrian environme new crossing point, for continuous building lin ground floor level.</li> <li>TROs may be required around the site.</li> <li>Any redevelopment of sensitively to the surro</li> <li>Any planning application</li> </ul>	build contribute to improving the nt along Thornton Road with a otway enhancements and a ne with active frontages at to control on-street parking this area should respond bunding historic context. on on this site must be ecific Flood Risk Assessment.	
Conclusion /	Summary:				

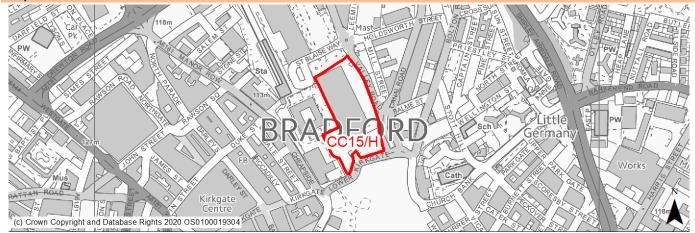
#### **Conclusion / Summary:**

RI

The site was previously allocated for residential use in the City Centre AAP (V1.10). This is a sustainably located site within the settlement boundary which will deliver approximately 40 residential units.

<b>Preferred Option</b>	Site Details:				
Site reference:	CC15/H	Site name:	Area we	st of Val	ley Road
Site location:	Regional City of Br	adford - City	Centre	Ward:	City Ward
Site description:	Level vacant site o	f former Roy	al Mail Sc	orting Of	fice located between Broadway, Forster Square
	station and Valley	Road.			

#### Map:



- I.I			
Proposed allocation:	Mixed Use	SHLAA reference:	CC/044
Indicative no. dwelling	: 300	Site area (Gross) (ha):	1.73
Ownership:	Private	Delivery timescales:	Developable (6-11 years)
Type (PDL/Greenfield):	PDL	Green Belt:	No
Flood Zone:	Flood Zone 1, Flood Zone 2 a	and Flood Zone 3a.	
Potential site access:		Public Transport Access	-
network. The existing si Canal Road would need	I from the surrounding road te entrances into the car park of to be closed and St Blaise Way a sole access / egress for the	on (Bradford Forster Squar	us stop and 800m of a rail station e).
Impact Assessments:			
for addition accompany	of the Area Action Plan process, hin the Sustainability Appraisal		
فيربا مراكلين المراجع	•	of the South Pennine Moors	s SPA/SAC and is therefore
	have any significant effects, a		s SPA/SAC and is therefore
Green Belt: N/A - Site	•		s SPA/SAC and is therefore
	have any significant effects, a not within the Green Belt.		

wider strategic objectives of the site.

- Part of this site may contain pockets of important and significant archaeological remains from the post medieval period to the 18th century.
  - Any scheme should improve north-south pedestrian links between the central shopping area/Broadway and the Forster Square Retail Park and railway station.
  - The potential of creating east-west routes between the Cathedral Quarter and station should also be explored.
  - New buildings should define the edge of the routes and should respond positively to the corners of Valley Road where it meets Lower Kirkgate and St Blaise Way.
  - Active ground floor frontages and improvements to the public realm should be provided on the key routes of St Blaise Way, Valley Road and Lower Kirkgate.
  - The scale of new development should respond to the surrounding historic context of the Cathedral Quarter and the Midland Hotel.
  - The wall of the former Midland Railway Station should be incorporated / retained as part of any scheme.
  - Development will be required to minimise traffic generation and incorporate a travel plan taking into account the adjacent core public transport, cycling and walking networks.

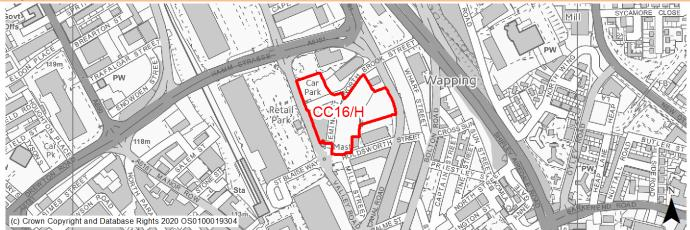
The site was previously allocated for mixed use in the City Centre AAP (CH1.2). This is a sustainably located brownfield site within the settlement boundary which will deliver approximately 300 residential units.

 Site reference:
 CC16/H
 Site name:
 North Brock Street, Valley Road

 Site location:
 Regional City of Bradford - City Centre
 Ward:
 City Ward

 Site description:
 Level site east of Forster Square Retail Park consisting of a mix of uses including surface car parking, vacant plots, retail, office uses and car repairs.
 Ward:
 City Ward





Allocation Details:				
Proposed allocation:		Housing	SHLAA reference:	CC/045
Indicative no. dwellings:		300	Site area (Gross) (ha):	1.67
Ownership:		Private	Delivery timescales:	Developable 6-15years
Type (PDL/G	reenfield):	PDL	Green Belt:	No
Flood Zone: Flood Zone 2 and Flood		Flood Zone 2 and Flood Zone 3a	l	
Potential site access:		Public Transport Accessibility:		
Primary vehicular access should be from Canal Road and Holdsworth Street Road or Hamme Strasse.			Site within 400m of a bus stop and 800m of a rail station (Bradford Forster Square).	
Impact Asses	sments:			
SA:	Site has been subject to a recent Sustainability Appraisal (SA) as part of the Area Action Plan process, for additional appraisal commentary please see the site reference within the Sustainability Appraisal accompanying the Local Plan.			
HRA:	This site is beyond the zones of influence of the South Pennine Moors SPA/SAC and is therefore unlikely to have any significant effects, a HRA is not required.			
Green Belt:	N/A - Site not within the Green Belt.			
Site Assessm	ent:			
Constraints and Opportunities: Development considerations:				tions:
<ul> <li>The site is currently located in Flood Zone 3a.</li> <li>The site has a number of important road frontages - Valley Road, Canal Road, Hamm Strasse and Holdsworth Street. Any new buildings should define and enclose these routes in terms of their scale and building line.</li> <li>The site is appropriate for tall buildings of high quality design.</li> </ul>			<ul> <li>A Masterplan will be required to establish the design framework and principles for the site which is in a number of different ownerships.</li> <li>A new area of public realm should be provided as part of any development and pedestrian permeability should be provided through the site connecting in to the wider network of routes.</li> <li>Any planning application on this site must be supported by a site-specific Flood Risk Assessment.</li> </ul>	
Conclusion / Summary:				

The site was previously allocated for residential use in the City Centre AAP (CH1.1). It has now been amended to remove parts in current use. This is a sustainably located brownfield site within the settlement boundary and can deliver at least approximately 300 residential units.

Preferred Option Site Details:         Site reference:       CC17/H       Site name:       High Point					
Site location:	/	CC17/H Site name: High Point			
	-	al City of Bradford - City Centre	Ward: City Ward	of the Verliebing Duilding	
Site descriptio	<b>n:</b> The site is currently occupied by the vacant former head quarters of the Yorkshire Building Society.				
Map:					
Car Park					
(c) Crown Copyright and Database Rights 2020 OS0100019304					
Proposed allo		Housing	SHLAA reference:	CC/047	
Indicative no.		-	Site area (Gross) (ha):	0.12	
	wenngs.				
Ownership: Type (PDL/Gre	onfield).	Private PDL	Delivery timescales: Green Belt:	Deliverable (0-5 years) No	
Flood Zone:	enneiu).	Flood Zone 1	Green beit.	NO	
Potential site		1000 20112 1	Public Transport Access	ibility:	
		from the surrounding road		is stop and 800m of a rail station	
		t or undercroft parking may be	(Bradford Forster Square).		
	acceptable with access off Providence Street.				
Amendments	Amendments to TROs around site would also be required.				
Impact Assess	nents:				
t i	Site has been subject to a recent Sustainability Appraisal (SA) as part of the Area Action Plan process, for additional appraisal commentary please see the site reference within the Sustainability Appraisal accompanying the Local Plan.				
	This site is beyond the zones of influence of the South Pennine Moors SPA/SAC and is therefore unlikely to have any significant effects, a HRA is not required.				
Green Belt: N/A - Site not within the Green Belt.					
Site Assessment:					
Constraints and Opportunities: Development considerations:					
<ul> <li>Air quality issues - site bordered by 3 heavily trafficked roads.</li> <li>Existing brutalist building of significant scale on key prominent gateway site into the city centre.</li> <li>Current external appearance of existing building is poor quality.</li> <li>As part of the refurbishment of the existing building there is an opportunity to improve its external appearance and provide active ground floor uses and surrounding public realm.</li> </ul>					

The site was previously allocated for residential use in the City Centre AAP (M1.4). This is a sustainably located site within the settlement boundary with recent prior notification approval which will deliver 87 residential units.

**Conclusion / Summary:** 

# Preferred Option Site Details: Site reference: CC18/H Site name: Buildings on Canal Road and Bolton Road Site location: Regional City of Bradford - City Centre Ward: City Ward Site description: The site comprises part vacant 4/5 storey historic mill buildings located between Canal Road and Bolton Road. Map: Site description: The site comprises part vacant 4/5 storey historic mill buildings located between Canal Road and Bolton Road.



Allocation Details:				
Proposed allocation:		Housing	SHLAA reference:	CC/068A, D, E
Indicative no. dwellings:		154	Site area (Gross) (ha):	0.22
Ownership:		Private	Delivery timescales:	Developable (6-11 years)
Type (PDL/G	reenfield):	PDL	Green Belt:	No
Flood Zone:		Flood Zone 1		
Potential site access:			Public Transport Accessibility:	
The site can be accessed from the surrounding road network.		Site within 400m of a bus stop and over 800m of a rail station (Bradford Forster Square).		
Impact Asses	ssments:			
SA:	See individu	al Sustainability Appraisal site co	omment in the accompany	ying report.
HRA:	This site is beyond the zones of influence of the South Pennine Moors SPA/SAC and is therefore unlikely to have any significant effects, a HRA is not required.			
Green Belt:	N/A - Site not within the Green Belt.			
Site Assessm	ent:			
<b>Constraints</b> a	Constraints and Opportunities: Development considerations:			
<ul> <li>The former warehouse buildings comprise listed and unlisted assets of high architectural/heritage value.</li> <li>The site is located within the Cathedral Precinct Conservation Area.</li> <li>Air quality issues.</li> </ul>		<ul> <li>The existing buildings are of architectural and heritage value and should be retained and converted.</li> <li>The conversion should maintain the traditional features and details of this listed buildings, originally warehousing.</li> <li>Development proposals should respond sensitively to the surrounding historic context and safeguard the character and setting of the Listed Building and adjacent listed buildings and conservation area.</li> <li>Development will be required to minimise traffic generation and incorporate a travel plan taking into account the adjacent core public transport, cycling and walking networks.</li> </ul>		

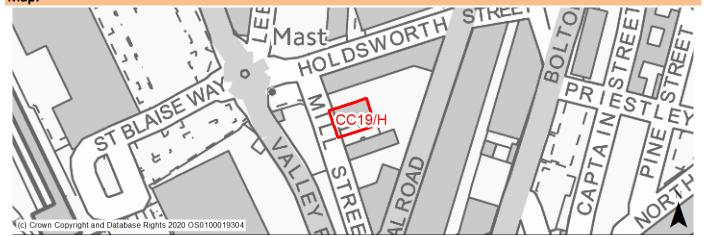
This is a sustainably located brownfield site within the settlement boundary, which will deliver approximately 154 residential units.

Site reference: CC19/H

Site name: 16-18 Mill Street

Site location: Regional City of Bradford - City Centre Ward: City Ward

**Site description:** The site comprises part vacant historic Grade II Listed mill building located on Mill Street. **Map:** 



Allocation De	Allocation Details:					
Proposed all	ocation:	Housing	SHLAA reference:	CC/068G		
Indicative no. dwellings:		27	Site area (Gross) (ha):	0.06		
Ownership:		Private	Delivery timescales:	Deliverable (0-5 years)		
Type (PDL/G	reenfield):	PDL	Green Belt:	No		
Flood Zone:		Flood Zone 1, Flood Zone 2 and Flood Zone 3a.				
Potential site	e access:		Public Transport Accessibility:			
The site can be accessed fr Street.		from the existing access on Mill	Site within 400m of a bus stop and over 800m of a rail station (Bradford Forster Square).			
Impact Asses	Impact Assessments:					
SA:	See individu	e individual Sustainability Appraisal site comment in the accompanying report.				
HRA:	This site is beyond the zones of influence of the South Pennine Moors SPA/SAC and is therefore unlikely to have any significant effects, a HRA is not required.					
Green Belt:	N/A - Site not within the Green Belt.					
Site Assessment:						
Constraints and Opportunities:			Development considerations:			
The former warehouse building is grade II listed.			Development proposals should respond sensitively to			
The site is located within the Cathedral Precinct			the surrounding historic context, and safeguard the			
Conservation Area.				of the Listed Building and		
<ul> <li>Flood Risk - located within Flood Zone 2 and 3a, with also areas of medium/high surface water flood risk.</li> </ul>			adjacent listed buildin	gs and conservation area.		
Conclusion / Summary:						

**Conclusion / Summary:** 

This is a sustainably located brownfield site within the settlement boundary, which will deliver approximately 27 units.

CC20/H

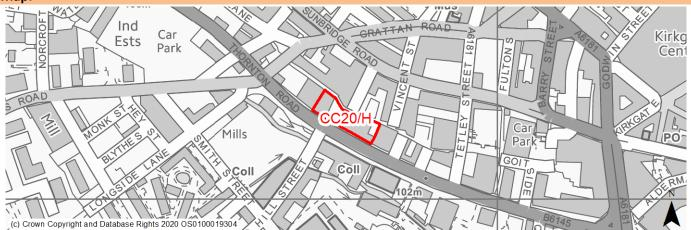
Site reference: Site location:

#### Site name: Thornton Road North

tion: Regional City of Bradford - City Centre Ward: City Ward

**Site description:** The site comprises land and buildings which are part vacant and part currently occupied, uses on the site include car repairs and door and gate sales, with unused upper floors.

#### Map:



<b>Allocation D</b>	etails:				
Proposed allocation:		Housing	SHLAA reference:	CC/073	
Indicative no. dwellings:		80	Site area (Gross) (ha):	0.35	
Ownership:		Private	Delivery timescales:	Developable (6-11 years)	
Type (PDL/G	reenfield):	PDL	Green Belt:	No	
Flood Zone:		Flood Zone 1 and 2			
<b>Potential sit</b>	e access:		Public Transport Accessibility:		
The site would be suitable for car free development given its accessible city centre location and closeness to a major signal junction.		Site within 400m of a bus stop and 800m of a rail station (Bradford Interchange/Forster Square).			
Impact Asse	ssments:				
SA: HRA:	Site has been subject to a recent Sustainability Appraisal (SA) as part of the Area Action Plan process, for additional appraisal commentary please see the site reference within the Sustainability Appraisal accompanying the Local Plan. This site is beyond the zones of influence of the South Pennine Moors SPA/SAC and is therefore				
Green Belt:		unlikely to have any significant effects, a HRA is not required. N/A - Site not within the Green Belt.			
		ot within the Green Beit.			
	Site Assessment:				
Constraints and Opportunities:			Development considerations:		
<ul> <li>The site is currently located with Flood Zone 2.</li> <li>The site lies within the Goitside Conservation Area and the design of new development should respond sensitively to the surrounding historic context.</li> <li>The site would be suitable for car free development given its accessible city centre location and closeness to a major signal junction.</li> </ul>			<ul> <li>should help to repair t along Thornton Road.</li> <li>New buildings should which runs through th the Goit. This route sh surfacing and courtyar</li> </ul>	line of new development he urban fabric of the area respond positively to the valley e site above the watercourse of ould be enhanced with new rd spaces.	

• Any development should include new street trees to improve the pedestrian environment on Thornton Road.

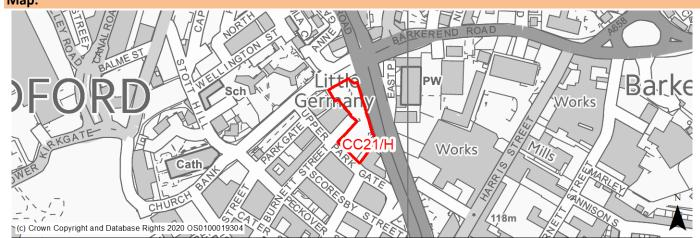
• TROs may be required to control on-street parking around the site.

The site was previously allocated for residential use in the City Centre AAP (V/1.5). This is a sustainably located brownfield site/buildings within the settlement boundary which will deliver approximately 80 residential units.

Site reference:CC21/HSite name:Burnett Street Car Park

Site location: Regional City of Bradford - City Centre Ward: City Ward

**Site description:** The site currently operates as a pay and display surface car park. **Map:** 



Allocation Details:						
Proposed allocation:	Housing	SHLAA reference:	CC/076			
Indicative no. dwellings:	60	Site area (Gross) (ha):	0.31			
Ownership:	Council	Delivery timescales:	Developable (6-11 years)			
Type (PDL/Greenfield):	PDL	Green Belt:	No			
Flood Zone: Flood Zone 1						
Potential site access:		Public Transport Accessibility:				
The site has existing vehicular access from Burnett Street.		Site within 400m of a bus stop and 800m of a rail station (Bradford Forster Square).				

Impact Assessments:						
SA:	Site has been subject to a recent Sustainability Appraisal (SA) as part of the Area Action Plan process, for additional appraisal commentary please see the site reference within the Sustainability Appraisal accompanying the Local Plan.					
HRA:	This site is beyond the zones of influence of the South Pennine Moors SPA/SAC and is therefore unlikely to have any significant effects, a HRA is not required.					

**Green Belt:** N/A - Site not within the Green Belt.

Site Assessment:			
Constraints and Opportunities:	Development considerations:		
<ul> <li>Air quality and noise issues connected with adjoining Shipley/Airedale Road.</li> <li>The site lies within the Little Germany Conservation Area and there are a number of Listed Buildings in its vicinity.</li> <li>Potential land stability issues - unrecorded shallow coal workings.</li> <li>The layout and scale of the buildings should respond to the sloping nature of the site.</li> </ul>	<ul> <li>New development should respond positively to the corners of the site, particularly at the junction of Barkerend Road/Shipley Airedale Road which should be a gateway feature.</li> <li>The scale and design of new development should respond sensitively to the surrounding historic context, and safeguard the character and setting of the nearby listed buildings.</li> <li>Strong landscaping will mitigate against the impact of the road junction.</li> </ul>		

### **Conclusion / Summary:**

The site was previously allocated for residential use in the City Centre AAP (CH1.5). This is a sustainably located brownfield site within the settlement boundary which will deliver approximately 60 residential units.

<b>Preferred Option</b>	Site Details:	
Site reference:	CC22/H	Site name: East Parade Car Park
Site location:	Regional City of Br	Bradford - City Centre Ward: City Ward
Site description:	The site currently	y operates as a pay and display surface car park.
Map:		
NH STREET	Eastbrook	South Sing Sing Sing Sing Sing Sing Sing Sing

Allocation Details:					
Proposed allocation:		Housing	SHLAA reference:	CC/078	
Indicative no	. dwellings:	50	Site area (Gross) (ha):	0.14	
Ownership:		Private	Delivery timescales:	Developable (6-11 years)	
Type (PDL/G	reenfield):	PDL	Green Belt:	No	
Flood Zone:		Flood Zone 1			
<b>Potential site</b>	e access:		Public Transport Access	ibility:	
Some undercroft parking may be acceptable with access from East Parade.		Site within 400m of a bu (Bradford Forster Square	s stop and 800m of a rail station e/Interchange).		
Impact Asses	ssments:				
			ty Appraisal (SA) as part of the Area Action Plan process, see the site reference within the Sustainability Appraisal		
HRA:		beyond the zones of influence of nave any significant effects, a HR.	the South Pennine Moors SPA/SAC and is therefore A is not required.		
Green Belt:	N/A - Site n	ot within the Green Belt.			
Site Assessm	ent:				
<b>Constraints</b> a	and Opportu	nities:	Development considerations:		
<ul> <li>Air quality issues.</li> <li>The site lies within the Little Germany Conservation Area and there is a group of Grade II Listed Buildings to the north-west.</li> <li>The site may be suitable for car free development given its sustainable location.</li> </ul>			<ul> <li>The scale and design of new development should respond sensitively to the surrounding historic context, and safeguard the character and setting of the nearby listed buildings.</li> </ul>		

The site was previously allocated for residential use in the City Centre AAP (CH1.7). This is a sustainably located brownfield site within the settlement boundary which will deliver approximately 50 residential units.

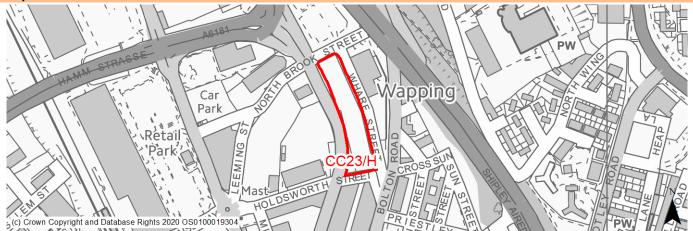
CC23/H Site name: Land West of Wharf Street

Site location: Regional City of Bradford - City Centre Ward: City Ward

**Site description:** The site is currently a vacant plot of land following the demolition of the industrial building (saw mill) a number of years ago. Part of the site currently operates as a rough-surfaced car park.

#### Map:

Site reference:



Allocation Details:						
Proposed allocation:		Housing	SHLAA reference:	CC/095		
Indicative no	. dwellings:	100	Site area (Gross) (ha):	0.49		
Ownership:		Private	Delivery timescales:	Developable (6-11 years)		
Type (PDL/G	reenfield):	PDL	Green Belt:	No		
Flood Zone:		Flood Zone 1				
<b>Potential site</b>	ibility:					
Primary vehicular access from Wharf Street would be desirable but an access off Canal Road at the western end of the site may be acceptable to serve a small car parking area.						
Impact Asses	ssments:					
SA:	Site has been subject to a recent Sustainability Appraisal (SA) as part of the Area Action Plan process, for additional appraisal commentary please see the site reference within the Sustainability Appraisal accompanying the Local Plan.					
HRA:	This site is beyond the zones of influence of the South Pennine Moors SPA/SAC and is therefore unlikely to have any significant effects, a HRA is not required.					
Crean Balt	N/A Cite net within the Creen Delt					

**Green Belt:** N/A - Site not within the Green Belt.

Site Assessment:	Site Assessment:								
Constraints and Opportunities:	Development considerations:								
<ul> <li>The site lines Canal Road, one of the main routes into the city centre.</li> <li>The site is suitable for new tall buildings in accordance with the principles set out in the Bradford City Centre Design Guide SPD.</li> </ul>	<ul> <li>New development should positively address this street in terms of scale, building line, and animating the street at ground floor level.</li> <li>The site should contribute towards improving the pedestrian environment and footway on Canal Road,</li> </ul>								
<ul> <li>The scale and design of new development should respond sensitively to the character of the adjacent Cathedral Precinct Conservation Area.</li> </ul>	including new tree planting.								
Conclusion / Summany									

#### **Conclusion / Summary:**

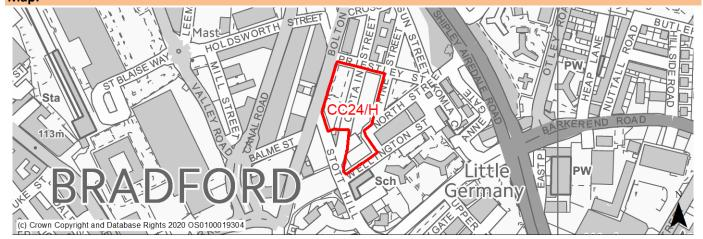
The site was previously allocated for residential use in the City Centre AAP (CH1.8). This is a sustainably located brownfield site within the settlement boundary which will deliver approximately 100 residential units.

Site reference: CC24/H Si

Site name: Cathedral Quarter A

Site location: Regional City of Bradford - City Centre Ward: City Ward

**Site description:** The site consists of a number of surface car parks either side of Captain Street. **Map:** 



Allocation Details:						
Proposed allocation:		Housing	SHLAA reference:	CC/096		
Indicative no. dwellings:		90	Site area (Gross) (ha):	0.70		
Ownership:		Private	Delivery timescales:	Developable (6-11 years)		
Type (PDL/G	reenfield):	PDL	Green Belt:	No		
Flood Zone:		Flood Zone 1				
Potential site	e access:		Public Transport Access	ibility:		
Primary vehicular access should be from Captain Street and/or Priestley Street. There should be no direct vehicular access to Bolton Road or Stott Hill.		here should be no direct	Site within 400m of a bus stop and 800m of a rail station.			
Impact Asses	ssments:					
SA: Site has been subject to a recent Sustainabi for additional appraisal commentary please accompanying the Local Plan.				•		
HRA: Green Belt:	unlikely to h	beyond the zones of influence of nave any significant effects, a HR. ot within the Green Belt.	he South Pennine Moors SPA/SAC and is therefore A is not required.			
Site Assessm						
		nities:	Development considerat	tions:		
<ul> <li>Constraints and Opportunities:</li> <li>Bolton Road is a key route into the city centre and new development should define the edge of the street, be of an appropriate scale and provide active frontages at ground floor level.</li> <li>The layout and scale of the buildings should respond to the sloping nature of the site and positive patterns of development in the area.</li> <li>Any new development should relate well to and improve the quality of the existing footpaths between Bolton Road and Stott Hill.</li> <li>The stone setted route of Captain Street should be retained and exploited as a focus of the development.</li> </ul>		<ul> <li>The scale and design of new development should respond sensitively to the surrounding historic context, and safeguard the character and setting of the two Listed Buildings.</li> <li>Road gradients should be a maximum 1 in 15, though 1 in 20 is desirable.</li> <li>The site is located in the city centre and therefore the development would be required to minimise traffic generation and incorporate a travel plan taking into account the adjacent core public transport, cycling and walking networks.</li> </ul>				

- The corner of Captain Street and Stott Hill could offer the opportunity for a new area of public realm.
- The site is adjacent the Cathedral Precinct Conservation Area and within 50m buffer of two listed buildings.

The site was previously allocated for residential use in the City Centre AAP (CH1.3). This is a sustainably located brownfield site within the settlement boundary, with outline planning approval which would deliver an estimated 90 dwellings on part of the site.

CC25/H

Site name: Land to the rear of Cathedral House

Site location: Regional City of Bradford - City Centre Ward: City Ward

**Site description:** The site was formerly warehousing, before being demolished and cleared, and is currently operating as a surface car park.



Site reference:



Allocation De	Allocation Details:					
Proposed allocation:		Housing	SHLAA reference:	CC/097		
Indicative no	. dwellings:	20	Site area (Gross) (ha):	0.08		
Ownership:		Council	Delivery timescales:	Developable (6-11 years)		
Type (PDL/G	reenfield):	PDL	Green Belt:	No		
Flood Zone:		Flood Zone 1				
Potential site	e access:		Public Transport Access	ibility:		
Some undero from Currer S		may be acceptable with access	Site within 400m of a but (Bradford Forster Square	is stop and 800m of a rail station e).		
Impact Asses	sments:					
<b>SA:</b> Site has been subject to a recent Sustainability Appraisal (S for additional appraisal commentary please see the site re accompanying the Local Plan.				•		
HRA:	unlikely to h	beyond the zones of influence of nave any significant effects, a HR.		SPA/SAC and is therefore		
Green Belt:	•	ot within the Green Belt.				
Site Assessm						
Constraints a			Development considerat			
<ul> <li>This site lies within the Little Germany Conservation Area and adjacent to the boundary of the Cathedral Quarter Conservation Area. It has Grade II listed buildings to its south-west and north-east and lies opposite the Grade I Listed Cathedral Church of St Peter.</li> <li>The site may contain pockets of important archaeological remains from the medieval period to the 18th century.</li> <li>The site may be suitable for car free development given its sustainable location.</li> <li>Any development on the site should respond to th building line, scale and design quality of existing buildings in the locality.</li> <li>The scale and design of new development should respond sensitively to the surrounding historic context, and safeguard the character and setting o the Conservation Areas at Little Germany and the Cathedral Quarter and of the surrounding listed buildings (including St Peter's Cathedral).</li> </ul>				d design quality of existing y. If new development should the surrounding historic d the character and setting of is at Little Germany and the l of the surrounding listed		
Conclusion / Summary:						

The site was previously allocated for residential use in the City Centre AAP (CH1.10). This is a sustainably located brownfield site within the settlement boundary which will deliver approximately 20 residential units.

Preferred Option Site Details:						
Sit	e reference:	СС26/Н	Site name:	Gate Hau	us 2	
Sit	e location:	Regional City of Bradford - City Centre Ward: City Ward				City Ward
Sit	e description:	The site was formerly warehousing and garages, before being demolished and cleared, and is				
		currently operating as a surface car park.				

#### Map:

$\langle \mathcal{O} \rangle = \langle \mathcal{O} \rangle / \langle \mathcal{O} \rangle $
The Second Secon
XV
CC26/H
ACAT
WE ROAD
TISTST - TIST
(c) Crown Copyright and Database Rights 2020 OS0100019304

Allocation Details:						
Proposed allocation:		Housing	SHLAA reference:	CC/099		
Indicative no. dwellings: 20		Site area (Gross) (ha):	0.14			
Ownership:		Private	Delivery timescales:	Developable (6-11 years)		
Type (PDL/G	reenfield):	PDL	Green Belt:	No		
Flood Zone:		Flood Zone 1				
Potential site	e access:		Public Transport Access	ibility:		
Some under from East Par	• •	may be acceptable with access	Site within 400m of a but (Bradford Interchange).	is stop and 800m of a rail station		
Impact Asses	ssments:					
SA: Site has been subject to a recent Sustainabili for additional appraisal commentary please accompanying the Local Plan.			see the site reference wit	hin the Sustainability Appraisal		
<b>HRA:</b> This site is beyond the zones of influence of unlikely to have any significant effects, a HRA				SPA/SAC and is therefore		
Green Belt:	N/A - Site n	ot within the Green Belt.				
Site Assessm	ent:					
<b>Constraints</b> a	and Opportu	nities:	Development considerations:			
<ul> <li>The site lies adjacent the Little Germany Conservation Area and there are a number of Listed Buildings located close by.</li> <li>Air quality issues.</li> </ul>		<ul> <li>Any development should create positive frontages to Leeds Road and East Parade and should animate the street at ground floor level.</li> <li>New development should respond to the existing positive character in Little Germany in terms of scale, building line and design quality, as well as contributing towards improving the pedestrian environment and footway on Leeds Road.</li> </ul>				

# **Conclusion / Summary:**

The site was previously allocated for residential use in the City Centre AAP (M1.3). This is a sustainably located brownfield site within the settlement boundary which will deliver approximately 20 residential units.

Preferred Option Site Details:						
Site reference	e: CC27/H	ł	Site name:	Stone St	reet	
Site location:	Region	al City of Br	adford - City	Centre	Ward: City Ward	
Site descripti	on: The site	e currently	operates as a	a surface	car park for the surround	ing businesses.
Map:						
C Crown Copyright and Database Rights 2020 OS0100019304						
Allocation De Proposed allo		Housing			SHLAA reference:	CC/100
•		Housing				
Indicative no	awenings:				Site area (Gross) (ha):	0.16
Ownership:		Private			Delivery timescales:	Developable (6-11 years)
Type (PDL/G	eenfield):	PDL Green Belt:			Green Beit:	No
	Flood Zone: Flood Zone 1					
Potential site access: The site can be accessed from the surrounding road network.		Public Transport Accessibility: Site within 400m of a bus stop and 800m of a rail station (Bradford Forster Square).				
Impact Assessments:						
SA:	Site has been subject to a recent Sustainability Appraisal (SA) as part of the Area Action Plan process, for additional appraisal commentary please see the site reference within the Sustainability Appraisal accompanying the Local Plan.					
HRA:	This site is beyond the zones of influence of the South Pennine Moors SPA/SAC and is therefore unlikely to have any significant effects, a HRA is not required.					
Green Belt:	N/A - Site n	ot within th	ne Green Bel <sup>i</sup>	t.		
Site Assessment:						
Constraints and Opportunities: D				Development considerations:		
• The site is	vithin the to	op of town	City Village		• Any development will	need to face onto Stone Street

- The site lies within the city Centre Conservation Area and directly adjacent a Grade II listed building (Registry Office) to the south.
- Existing trees to rear of the site.
- The site lends itself to a linear form of development which defines the edge of Stone Street.
- The site would be suitable for car free development given its highly accessible city centre location.

- Any development will need to face onto Stone Street and Manor Row.
- The scale of new buildings should respond to those adjacent on Stone Street and Manor Row.
- The scale and design of new development should respond sensitively to the surrounding historic context and safeguard the character and setting of the adjacent listed buildings.

Masterplan area.

The site was previously allocated for residential use in the City Centre AAP (M1.3). This is a sustainably located brownfield site within the settlement boundary which will deliver approximately 20 residential units.

	Preferred Option Site Details:					
e: CC28/⊦		d buildings east of Grattan Road				
	al City of Bradford - City Centre	Ward: City Ward				
on: The site	e is currently part occupied and o	consists of large mill building and warehouse (Holdings				
Mill) with the southern part operating as a stone salvage and reclamation.						
d ts Park						
	tts 2020 OS0100019304					
ocation:	Housing	SHLAA reference: CC/113				
. dwellings:	80	Site area (Gross) (ha): 0.20				
	Private	Delivery timescales: Developable (6-11 years)				
reenfield):	PDL	Green Belt: No				
	Flood Zone 1					
access:		Public Transport Accessibility:				
		Site within 400m of a bus stop and 800m of a rail station				
	-	(Bradford Interchange/Forster Square).				
	•					
	an subject to a recent Sustainabi	lity Appraisal (SA) as part of the Area Action Plan process				
Site has been subject to a recent Sustainability Appraisal (SA) as part of the Area Action Plan process, for additional appraisal commentary please see the site reference within the Sustainability Appraisal accompanying the Local Plan						
	•	the South Pennine Moors SPA/SAC and is therefore A is not required.				
Green Belt: N/A - Site not within the Green Belt.						
Site Assessment:						
nd Opportu	nities:	Development considerations:				
	in the Goitside Conservation	<ul> <li>Hollins Mill is a key unlisted building of high</li> </ul>				
	Mill) wi ar ark ark ark ark ark ark ark ark ark	Mill) with the southern part operating a ar ar bill of the southern part operating a ar ar bill of the southern part operating a ar ar bill of the southern part operating a coation of the southern of th				

account the adjacent core public transport, cycling and walking networks.

### **Conclusion / Summary:**

This is a sustainably located brownfield site within the settlement boundary which will deliver approximately 80 residential units.

 Site reference:
 CC29/H
 Site name:
 Former college Old Building, Great Horton Road

 Site location:
 Regional City of Bradford - City Centre
 Ward:
 City Ward

 Site description:
 The site comprises the former Bradford College Old Building
 Old Building

**Site description:** The site comprises the former Bradford College Old Building.

#### Map:

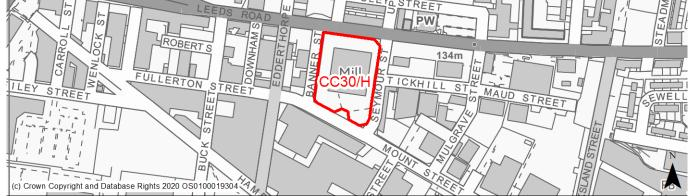
······································
College
Univ Mast
University
CC29/H Liby PW
PO Coll Mus Mus
(c) Crown Copyright and Database Rights 2020 OS0100019304

Allocation Details:					
Proposed allocation:		Housing	SHLAA reference:	CC/114	
Indicative no. dwellings:		190	Site area (Gross) (ha):	0.58	
Ownership:		Private	Delivery timescales:	Deliverable (0-5 years)	
Type (PDL/Greenfield):		PDL	Green Belt:	No	
Flood Zone:		Flood Zone 1			
Potential site access:			Public Transport Access	Public Transport Accessibility:	
The site has existing restricted vehicular access from Carton Street.			Site within 400m of a bus stop and 800m of a rail station (Bradford Interchange).		
Impact Asses	sments:				
SA:	See individu	al Sustainability Appraisal site co	mment in the accompanying report.		
<b>HRA:</b> This site is beyond the zones of influence of tunlikely to have any significant effects, a HRA		he South Pennine Moors SPA/SAC and is therefore A is not required.			
<b>Green Belt:</b> N/A - Site not within the Green Belt.					
Site Assessment:					
Constraints and Opportunities:			Development considerations:		
<ul> <li>The building is a Grade II listed, considered to be one of the most historic and iconic buildings in Bradford city centre.</li> <li>Air quality issues with on street parking adjacent on adjacent highways and footways, the change to residential may exacerbate this.</li> </ul>		<ul> <li>Any development should involve the retention and conversion of the existing listed buildings.</li> <li>Development should respond sensitively to the surrounding historic context, and safeguard the character and setting of the Listed Building and adjacent listed buildings.</li> <li>Proposals should minimise any alterations that maybe harmful to the listed building.</li> </ul>			

# **Conclusion / Summary:**

This is a sustainably located brownfield site within the settlement boundary, which will deliver approximately 190 residential units.

Preferred Option Site Details:					
Site reference:	СС30/Н	0/H Site name: 496 Leeds Road			
Site location:	Regional City of Bradford - City Centre Ward: Bowling and Barkerend Ward				
Site description:	The site is level and comprises vacant building and land opposite shops and residential use in a mixed area.				
Map:					
A647					



	Allocation Details:				
	Proposed allocation:	Housing	SHLAA reference:	CC/116 (SE/042)	
	Indicative no. dwellings:	70	Site area (Gross) (ha):	0.78	
	Ownership:	Private	Delivery timescales:	Developable (6-11 years)	
	Type (PDL/Greenfield): PDL		Green Belt:	No	
Flood Zone: Flood Zone 2					
	Potential site access:		Public Transport Accessibility:		
	C'1 1 1 1 1				

Site access is available from Lower Mount Street from existing access. Direct access onto Leeds Road is unlikely station (Bradford Interchange). to be acceptable.

Site within 400m of a bus stop and over 800m of a rail

Impact Asse	Impact Assessments:					
SA:	<ul> <li>The site could deliver major positive effects for residents on the health and education SA Objectives as a result of being within the target distances for all necessary health facilities and centres for primary and secondary education.</li> <li>A significant adverse effect has been predicted for the air quality SA Objective as a result of the site being entirely within the CAZ. Development here could potentially make achieving air quality improvement targets within the CAZ more difficult.</li> <li>Minor positive effects were predicted for nearly all other socio-economic themed SA Objectives due to the benefits of new residential development for the local economy as well as the location of the site in relation to transport links, local services and amenities, and employment areas.</li> <li>As a PDL site containing a large building, there are opportunities here for achieving biodiversity net gains and enhancing the local townscape character, depending on the design and implementation of the development.</li> <li>The only other adverse effect predicted for the site is minor, and related to an increase in water consumption, which has been predicted at nearly all sites.</li> </ul>					
HRA:	This site is beyond the zones of influence of the South Pennine Moors SPA/SAC and is therefore unlikely to have any significant effects, a HRA is not required.					
Green Belt:	N/A - Site not within the Green Belt.					
Site Assessm	ite Assessment:					
Constraints	and Opportunities:	Development considerations:				
<ul> <li>Air quality</li> </ul>	vissues.	Site is suitable for higher density development.				

• The site presents an opportunity to regenerate a vacant site and replace an unattractive building on a key Gateway corridor into the city centre.

## **Conclusion / Summary:**

This is a sustainably located brownfield site within the settlement boundary, which will deliver approximately 70 residential units.